

# **Smart Traffic Light System**

Aditi Penmahale<sup>1</sup>, Mayuri Halde<sup>2</sup>, Chaitali Tarle<sup>3</sup>, Chetna Patil<sup>4</sup>

1,2,3,4 Information Technology Department, India 1,2,3,4 Savitribai Phule Pune University

#### Abstract—

Crisis reaction vehicles, for example, ambulances and fire engines, can't stand to sit around while looking out for traffic signals. These vehicles need a framework that would permit them to securely cross the traffic signals immediately. We propose a brilliant traffic signals framework (STLS) that utilizes an Android application, Google maps, miniature controlled traffic signals and the Internet for interfacing them together. The Android application permits a client to choose the objective, Google maps locate the briefest way to the objective and position of all traffic lights on the way, the portable application sends the appearance time for each traffic light regulators. In the long run, when the vehicle will show up at the traffic signals, it will discover them opened with no contention with different signs.

A research facility model is made utilizing an Arduino microcontroller to control the traffic signals spoke to by LEDs on a breadboard, while a completely useful model with genuine traffic. This paper focuses on emergency vehicle leeway.

Keywords— "Traffic signals, Android application, Google maps, Traffic light regulators, LEDs"

## I. INTRODUCTION

Most pieces of gigantic city are seriously influenced by immense gridlock with expanding number of existing vehicles. Matured traffic flagging frameworks, inadequate police man power, street spaces and awful restricted driving propensities make favourable to ached traffic blockages. Gridlock negatively affects economy, causes genuine air contamination and commotion contamination and subsequently deteriorates the in general ecological conditions. To diminish gridlock, a legitimate brilliant flagging framework is fundamentally should have been created and introduced. Under customary conditions, the utilized traditional traffic control signals in metro urban areas principally have two deformities whereby time allotments are fixed what's more, the regulator can't recognize crisis vehicles drawing closer.

Traffic Signals or Traffic Signals are flagging gadgets that are utilized to control the progression of traffic. For the most part, they are situated at intersections, convergences, 'X' streets, person on foot intersections and so on and substitute the need of who needs to stand by and who needs to go. The traffic signals will give guidelines to the clients (drivers and people on foot) by showing lights of standard tone. The three shadings utilized in traffic signals are Red, Yellow and Green [1].

The framework should be utilized to control the traffic signals for smooth and safe development of traffic. These control frameworks comprises of electro mechanical regulators with perfect timing instruments or current strong state electronic frameworks with simple arrangement and upkeep. The primary issue looked by individuals these days is traffic block, which can be controlled generally by making our traffic signal control a savvy one.

Traffic clog is serious issue in urban communities of agricultural nations like India. The point of this undertaking is to pass crisis vehicles like VIP Vehicles, ambulances, fire trucks to their objections at the soonest by utilizing astute traffic control framework. Henceforth we need to executed framework by utilizing Image Processing and innovation like GPS.

## II. LITERATURE SURVEY

The current traffic signal frameworks (TCS) inside the metro urban areas of India are wasteful because of irregularity inside the traffic thickness design for the duration of the day. The traffic signal clocks



have a firm period to alter traffic between various bearings. Because of this, the vehicles need to stand by an all-encompassing time but the traffic thickness is very less. In the event that the traffic signal clock (TST) is regularly modified to be controlled with the ceaselessly fluctuating traffic thickness, the matter of gridlock can be frequently diminished to an essentially lower level

Crisis vehicles like emergency vehicle and fire engines need to come to their objections as the soonest. In the event that they invest parcel of energy in the gridlocks, esteemed existences of numerous individuals might be in danger.From the previous many years, the board of traffic has been perhaps the greatest issue of modernization. Analysts have followed far to defeat the traffic emergencies. Directly from the earliest starting point of "Manual Traffic Control" in which labor was needed to control the traffic. Contingent upon nations and states the traffic polices are dispensed to various zones to control traffic.

These men convey sign board, sign light and whistle to control the traffic. They are told to wear explicit regalia to be handily distinguished by the drivers. Gridlock out and about is probably the most issue that emergency vehicle, fire units, furthermore, police are confronted. They may stall out in this status, which could danger patient's lives. Likewise, right now, these vehicles utilize the alarm to advise other street client to make the way which is irritating methodology same times. Many investigates attempt to discover answers for transportation and traffic the board utilizing various methodologies utilizing sensors.artificial knowledge procedures, remote sensor organizations and GPS.

Since shortcoming of powerful traffic framework brings about colossal financial misfortune. It will likewise restore loss of living souls. In this way, an extraordinary work has been done to manage these issues.

> According to IEEE paper distributed on Intelligent Traffic Control System utilizing IR sensors(2009) decides vehicle checking and thickness of vehicles on street. The volume of vehicles will be determined dependent on

information got from IR sensors and sets the working season of traffic signals.

> A paper is distributed by Dr. r. s. Deshpande, J. G. Rana on Traffic Control System Based on Embedded Technology(2012). This paper utilizes sensor hubs and organizations notwithstanding installed innovation to oversee gridlock through correspondence between each intersection and controls clog dependent on data got from other past intersections.

> According to proposed technique for Chakkaphong Suthaputchakun, Zhili Sun and Mehrdad Dianati the framework will show status of traffic signals ahead of time to all crisis vehicles. With the goal that driver of vehicle can drop down the intersection as indicated by the got status. However, there might be an opportunity of event overspeed idea brings about mishaps.

Nicole D'1az, Jorge Guerra, Juan Nicola in their paper Smart Traffic Light Control System clarified plan and execution of a self-ruling traffic light framework, with traffic-based planning for improving traffic flow efficiency in metropolitan streets. The significance of changing light planning lengths of current traffic lights to timing lengths that fluctuate contingent upon the quantity of vehicles in the roads, and of how the proposed keen traffic light framework would help to continually refresh these seasons of programmed way is introduced. To accomplish this, an IoT framework dependent on the Raspberry Pi stage and PIR sensor will be planned, in view of expandability, as the plan for executing camera-related capacities will be layed out. traffic lights are not great and the may cause extra postponements in traffic In the current work this article fills in as an establishment for a bigger task including absolute traffic control robotization utilizing the savvy traffic light [2]/

Dr.Priyadharsini.C, Shibin Balu have examined in their paper Smart Traffic Congestion Control System that traffic signals at the intersections assume a significant job in decreasing traffic blockage. With the expansion in the quantity of vehicles and absence of street foundation, most of the streets are having traffic jam issues. Because of this, the holding up season of the explorer has been



expanded. These are for the most part due to the inefficient working of the traffic signal The circumstance turns out to be far and away more terrible pinnacle and non-top hours when any traffic signals are idle adding more separation at intersections. To address the traffic blockage issue different plans, for example, inductive circles, picture handling strategy, and so on We have in this paper identified the picture preparing method and dependent on the thickness of the vehicles traffic signal is controlled. A picture handling procedure is proposed in this paper .Conventional technique for traffic light frameworks can't manage the progressing issues encompassing blockage. The current traffic light models are not fit to handle issues, for example, traffic jams, simple entry for crisis vehicles and anticipation of mishaps. To neutralize these issues, they propose the 'Savvy traffic light control framework'[3].

## III. PROPOSED METHDOLOGY

GPS Algorithm:

This gets conceivable with the assistance of Google Play administrations, which encourages adding area attention to your application with mechanized area following, geofencing, and movement acknowledgment. This instructional exercise tells you the best way to utilize Location Services in your APP to get the current area, get intermittent area refreshes, look into addresses and so forth

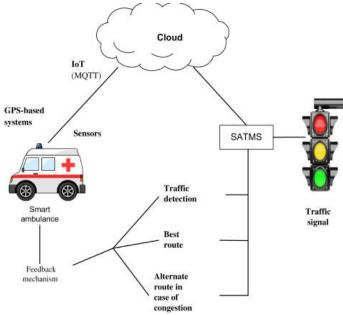


Fig. 1 Working of Traffic Light System

• The Location Object: The Location object speaks to a geographic area which can comprise of a scope, longitude, time stamp, and other data, for example, bearing, height and speed.

• Get the Current Location: To get the current area, make an area customer which is LocationClient object, interface it to Location Services utilizing associate() technique, and afterward call its getLastLocation() strategy. This technique restores the latest area as Location object that contains scope and longitude organizes and other data as clarified previously. To have area based usefulness in your movement, you should execute two interfaces

Secure Hash Algorithms:

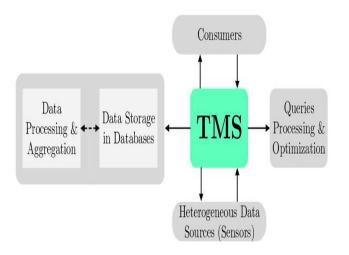
Secure Hash Algorithms, otherwise called SHA, are a group of cryptographic capacities intended to keep information made sure about. It works by changing the information utilizing a hash work: a calculation that comprises of bitwise activities, particular increases, and pressure capacities. These calculations are intended to be single direction capacities, implying that whenever they're changed into their individual hash esteems, it's basically difficult to change them back into the first information. A typical use of SHA is to encoding passwords, as the worker side just requirements to monitor a specific client's hash esteem, instead of the genuine secret word. This is useful in the event that an aggressor hacks the information base, as they will just find the hashed capacities and not the real passwords, so if they somehow managed to enter the hashed an incentive as a secret phrase, the hash capacity will change over it into another string and consequently deny access.

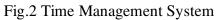
• SHA-1:Secure Hash Algorithm 1, or SHA-1, was created in 1993 by the U.S. government's guidelines office National Institute of Standards and Technology (NIST).

It is generally utilized in security applications and conventions, including TLS, SSL, PGP, SSH, IPsec, and S/MIME.SHA1 works by taking care of a message as a spot line of length under 264 pieces, and delivering a 160-piece hash esteem known as a message digest. Note that the message beneath is



spoken to in hexadecimal documentation for conservativeness.





## **IV.** SYSTEM ARCHITECHURE

As the number of inhabitants in the advanced urban communities is expanding, the vehicular travel is moreover expanding prompting blockage on streets. The normal number of vehicles in India is developing at the pace of 10.16% every year, in the course of the most recent couple of years. Going through hours in gridlock has become a vital part of metropolitan way of life. The customary technique for traffic signal uses fixed traffic posts on the left half of the street at the traffic intersections that show the traffic signal. The consistent expansion in the quantity of cars out and about has intensified the significance of overseeing traffic stream proficiently to streamline usage of existing street limit. As of now significant urban communities are covered under the reconnaissance of CCTV camera with the goal that the vehicles and people are followed.

We utilize a layered engineering of keen traffic lights framework (STLS) comprising of actual layer, middleware and application layer as appeared in fig. The middleware comprises of a connector layer and a transitory information base which gets ongoing information from Google guides and MQTT broker. The Physical Layer of STLS comprises of different sensors in the framework remembering GPS sensor for portable, WiFi or Ethernet chip for availability, LED lights and Arduino for controlling the lights. The Adapter

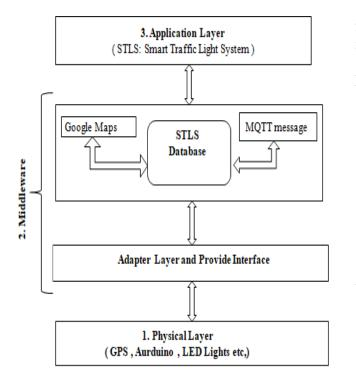
Layer works like a customer covering for different STLS advancements giving data to the framework, for example, GPS and WiFi and so on It fills in as a gadget driver that permits different STLS advancements to consistently work with the middleware.

The Middleware is answerable for a few capacities, including the recovery and handling of crude information from accessible sensors in the framework. The STLS Database is a brief information base which contains the new information gave by Google Maps and MQTT message agent. The Google Maps information is utilized to find most limited way and the area of traffic lights on the way. The MQTT convention is utilized to distribute appearance times for each traffic light on the way and to disseminate this data to all the supporter traffic lights.

The Application Layer comprises of an Android application running on a cell phone. Fig. shows the Android application. The Android application permits a client to choose start area and final objective. Google maps are utilized to find the most brief way from source to objective and the situation of all traffic signals on the way. The Android application at that point sends the appearance time for each traffic light to their particular traffic signal regulators. In the end, when a crisis reaction vehicle shows up at the traffic lights on way to objective, it finds them opened with no conflict with different signs on the crossing point.

Proposed framework utilizes a novel blend of innovations that contrasts from the current methods. It utilizes an Android application, MOTT convention, Google maps, microcontrolled traffic signals and the Internet for interfacing them together. The Android application permits a client to choose start area and last objective. Google maps are utilized to locate the briefest way from source to objective and discover the situation of all traffic lights on the way. The Android application at that point sends the appearance time for each traffic signal to their particular traffic light regulators. In the end, when the vehicle will show up at the traffic signals, it will discover them opened with no contention with different signs.





## Fig.3 Architecture of System

## V. FUTURE SCOPE

For the old and impaired ones, all the more intersection time might be given. This can be actualized utilizing RFID whereby those people will be given the card. At the point when these cards are tapped on perusers gave, crossing time might be expanded. Programmed road lighting can be made related with this to make it more energy effective as well. At the point when the presence of a vehicle or individual id recognized, the lights can be made more splendid. For over-speeding, picture preparing might be utilized in future ventures to make it more precise

## CONCLUSIONS

A few passing might have been dodged if the crisis groups interceded quicker. Crisis reaction vehicles ought not to sit around idly while looking out for traffic signals. We have proposed a shrewd traffic signals framework (STLS) that utilizes an Android application, Google maps, micro-controlled traffic signals and the Internet for associating them together which can permit crisis reaction vehicles to securely cross the traffic signals immediately. The proposed framework is far superior to different frameworks accessible in this class as it utilizes map procedure.

Favorable circumstances of STLS

- Easy to execute.
- Allows a crisis vehicle to pass rapidly
- There will be no conflicts at all with different signs on a similar intersection.
- No one will see that there is a crisis vehicle coming; the
- Traffic lights will appear to be working typically.
- It sends order to all traffic lights on the way of crisis reaction vehicle

The proposed framework can give most brief/quickest way to the objective with all traffic signals opened so crisis reaction vehicles don't have to look out for traffic signals which would save numerous lives at serious risk. The assessment of the completely useful model shows that he proposed framework has superior and is 100% solid.

#### REFERENCES

- [1] Dr. Muhammad Akhlaq, Khalid M. Almuraykhi "STLS: Smart Traffic Lights System for Emergency Response Vehicles"International Conference On Computer and Information Sciences(ICCIS)2019. pp.1-7.
- [2] Nicole D'1az, Jorge Guerra, Juan Nicola "Smart Traffic Light Control System" International Journal of Computer Applications, vol. 154 no. 7pp. 1-42018 IEEE
- [3] Dr.Priyadharsini.C, Shibin Balu "Smart Traffic Congestion Control System" Third International Conference on Computing Methodologies and Communication (ICCMC 2019):pp.1-42019 IEEE
- [4] D.Aswani C. Padma (Ph.D) "Smart Traffic Control System for Emergency Vehicle Clearance" International Research Journal of Engineering and Technology (IRJET) 2016



[5] Nellore Kapileswarand Gerhard P. Hancke."Traffic management for emergency vehicle priority based on visual sensing." Sensors 16.11 (2016): 189