

Advanced Drone Surveillance System for Traffic Management

Devagiri Mohan Reddy¹, Sudhanshu Kumar Jha², Mothukuri Anjanivas Reddy³, Kondeboina Saikiran⁴,
Mrs.V.Ragavarthini⁵

^{1,2,3,4} UG Student, ⁶Associate Professor

Department of CSE

KALASALINGAM ACDAEMY OF RESEARCH AND EDUCATION

Krishnankoil, Virudhunagar, Tamilnadu-626126

¹9920004782@klu.ac.in, ²9920004570@klu.ac.in, ³9920004579@klu.ac.in, ⁴9920004542@klu.ac.in,

⁵ v.ragavarthini@klu.ac.in

ABSTRACT:

The rapid urbanization and increasing vehicle traffic in metropolitan areas have given rise to a significant challenges in traffic management. Traditional methods of a traffic monitoring and control often struggle to cope with the dynamic and complex nature of urban traffic patterns. In this context, we propose an innovative Drone Surveillance System for Traffic Management to revolutionize the way traffic is monitored, analyzed, and optimized in urban environments.

Our system leverages state-of-the-art drone technology equipped with advanced sensors, high-resolution cameras, and intelligent algorithms to provide real-time traffic insights. Drones are deployed strategically across key traffic arteries, allowing for comprehensive aerial coverage and data collection. The system focuses on several key objectives: real-time traffic monitoring, incident detection, traffic flow

analysis, optimized traffic signal control, emergency response support, data-driven decision making, and ensuring privacy and security compliance.

By the employing cutting-edge computer vision algorithms, machine learning techniques, and data analytics, the Drone Surveillance System processes vast amounts of traffic data with speed and precision. The system detects the traffic incidents and the such as accidents and road hazards promptly, enabling swift a responses from emergency services. It analyzes traffic patterns and predicts congestion, allowing for adaptive traffic signal control and dynamic route optimization, thereby minimizing congestion and reducing travel time for a commuters.

One of the system's notable features is its a ability to the support emergency response teams effectively. Drones identify incidents and relay on the critical information to emergency services,

enabling rapid deployment and efficient management of emergencies. Moreover, the system ensures the privacy of individuals through strict adherence to regulations and deploys robust security measures to safeguard data integrity.

An important advancement in the urban traffic control system is the Drone Surveillance System for Traffic control. The technology turns traditional traffic management into a proactive, flexible, and data-driven procedure by utilizing the power of drones, real-time data processing, and sophisticated algorithms. This innovation not only makes urban transportation more efficient, but it also helps to improve road safety by lowering accident rates, easing traffic, and creating a more sustainable urban environment.

Keywords:

Traffic Management, Real-time Monitoring, Incident Detection, Traffic Flow Analysis, Optimized Traffic Signal Control, Machine Learning Techniques. Drone Surveillance System

INTRODUCTION:

Cities all over the world are struggling to find creative and effective solutions for traffic management as a result of growing urbanization and the sharp rise in vehicle traffic. Transportation system inefficiencies, accidents, and congestion not only reduce economic output

but also seriously jeopardize environmental sustainability and public safety. Developing successful solutions to tackle these difficulties requires leveraging the potential of new tools as technology develops. An example of a novel technology with great potential to transform traffic management is the Advanced Drone Surveillance System..

In the past, ground patrols, permanent surveillance cameras, and sporadic overhead inspections were the mainstays of traffic management. But these approaches frequently fail to deliver the complete, dynamic, and real-time data needed to make quick, well-informed judgments. Modern drone surveillance systems are causing a stir because they provide a revolutionary way to monitor and control traffic. These unmanned aerial vehicles, outfitted with cutting-edge cameras, sensors, and real-time data processing capabilities, offer an unparalleled aerial viewpoint that helps law enforcement quickly and precisely monitor traffic patterns, identify accidents, detect congestion, and assess road conditions.

The pillars of traffic management in the past included ground patrols, surveillance cameras that were always there, and occasionally overhead inspections. However, these methods often fall short of providing the comprehensive, dynamic, and real-time data required to make

prompt, well-informed decisions. The groundbreaking method that modern drone surveillance systems monitor and control traffic is making a stir. Equipped with state-of-the-art cameras, sensors, and real-time data processing capabilities, these unmanned aerial vehicles provide an unmatched aerial perspective that aids law enforcement in accurately and swiftly tracking traffic patterns, identifying collisions, spotting traffic jams, and evaluating road conditions.

Key Components of an Advanced Drone Surveillance System:

1. **High-Resolution Cameras:** Drones come with high-definition cameras that can take sharp pictures and films even at high altitudes. These cameras give authorities precise images of the traffic situation, enabling them to efficiently keep an eye on events, bottlenecks, and congestion.
2. **Sensors and LiDAR Technology:** Drones can be fitted with a variety of sensors, such as LiDAR (Light Detection and Ranging), which is an extremely accurate distance measurer. Using LiDAR technology, comprehensive 3D maps of the landscape can be created, which aids in determining the state of the road surface and possible dangers.

3. **Real-Time Data Processing:** Many sensors, including LiDAR (Light Detection and Ranging), a very precise distance measurer, can be installed on drones. Comprehensive 3D maps of the terrain may be produced with LiDAR technology, which helps identify potential hazards and the condition of the road surface.

4. **Communication Systems:** Drones have strong communication systems that enable data to be transmitted to traffic management centers seamlessly. This guarantees that the data gathered by unmanned aerial vehicles (UAVs) reaches relevant authorities promptly, facilitating timely decision-making and action.

5. **Autonomous Navigation:**

Autonomous navigation systems on modern drones enable them to fly pre-planned routes and adjust to changing weather conditions. Drones that operate autonomously are able to cover big regions quickly and continuously monitor areas without the need for human intervention.

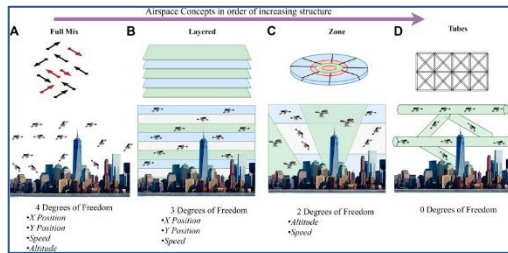


FIG A

OBJECTIVE:

The primary objective of the Sky Watcher project is to develop and implement an advanced drone surveillance system for efficient traffic management. The system aims to:

Real-Time Traffic Monitoring: Implement a drone surveillance system to provide real-time monitoring of traffic flow, congestion, and incidents on roads and highways. The objective is to capture instant data about traffic conditions to enable rapid response and decision-making by traffic authorities.

Accurate Incident Detection: Develop algorithms and techniques for accurate detection of traffic incidents, including accidents, breakdowns, and road hazards. The goal is to promptly identify and report incidents to emergency services and traffic management centers, ensuring swift response and minimizing disruptions.

Dynamic Traffic Pattern Analysis: Utilize drone-collected data to analyze dynamic traffic

patterns, including peak traffic hours, congestion hotspots, and traffic density fluctuations. Understanding these patterns is essential for optimizing traffic signal timings, road designs, and urban planning strategies.

Optimized Traffic Flow: Implement algorithms for intelligent traffic signal control and adaptive traffic management based on real-time drone data. The objective is to optimize traffic flow, reduce congestion, and minimize travel time for commuters, thereby enhancing overall transportation efficiency.

Enhanced Emergency Response: Enable drones to identify accidents and other emergencies quickly, allowing emergency services to reach the scene faster. Improve coordination between drones and emergency response teams to enhance the overall effectiveness of accident response and medical assistance.

Data-Driven Decision Making: Utilize data collected by drones to generate actionable insights and inform data-driven decision-making processes. Analyze historical and real-time traffic data to identify trends, patterns, and potential areas for infrastructure improvement, leading to informed policy formulation and urban development.

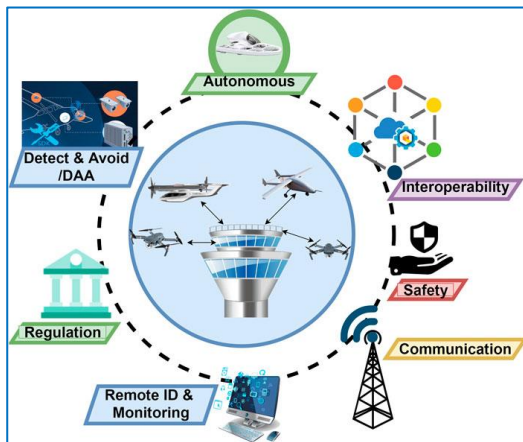


FIG B

LITERATURE REVIEW

^[1]A Review of UAV Applications in Civil Engineering and Urban Planning

Provides an overview of UAV applications, including traffic monitoring and management.

Discusses the benefits of UAVs in traffic data collection, congestion analysis, and infrastructure planning.

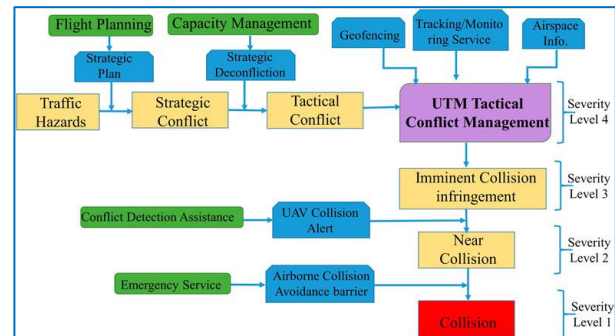
^[2] Integration of Drones in Intelligent Transportation Systems”

Examines the integration of drones into intelligent transportation systems (ITS).

Discusses the role of drones in real-time traffic monitoring, data analytics, and adaptive traffic control.

Explores challenges related to airspace regulations and data privacy in drone-based ITS applications.

FIG C



[3]

Drones in Smart Cities: A Comprehensive Review on Applications and Challenges

Provides an overview of drone applications in smart cities, including traffic management.

Discusses the role of drones in traffic flow optimization, emergency response, and environmental monitoring.

Addresses challenges such as energy efficiency, security, and public acceptance of drone technology.

^[4] Traffic Flow Estimation and Prediction Using Drone-Based Sensing: A Review

Focuses on traffic flow estimation and prediction techniques using data collected by drones.

Discusses algorithms for real-time traffic flow analysis and prediction models based on drone-sensed data.

Highlights the importance of accurate traffic flow predictions for proactive traffic management strategies.

[5] A Survey on Drone-Based Traffic Monitoring and Management Systems in Smart Cities

Surveys existing drone-based traffic monitoring and management systems deployed in smart cities.

Discusses the integration of drones with other technologies, such as IoT and cloud computing, for comprehensive traffic solutions.

Presents case studies and assesses the impact of drone-based systems on traffic efficiency and urban mobility.

[6] Traffic Flow Estimation and Prediction Using Drone-Based Sensing: A Review

Focuses on traffic flow estimation and prediction techniques using data collected by drones.

Discusses algorithms for real-time traffic flow analysis and prediction models based on drone-sensed data.

Highlights the importance of accurate traffic flow predictions for proactive traffic management strategies.

[7] Drone-Based Monitoring of Road Surface Conditions: A Review

Focuses on the use of drones to monitor road surface conditions, including potholes, cracks, and wear.

Discusses sensor technologies such as LiDAR and thermal imaging for detailed road surface analysis.

Highlights the importance of proactive road maintenance based on drone-collected data.

PROPOSED WORK:

System Overview

The drone surveillance system for traffic management will consist of three main components:


1. **Drones:** High-altitude, long-endurance drones equipped with cameras and sensors will be deployed to monitor traffic conditions.



2. **Ground Station:** The ground station will be responsible for controlling the drones, receiving data from the drones, and analyzing the data to generate insights.



3. Traffic Management System (TMS): The TMS will integrate the insights from the drone surveillance system with data from other sources, such as traffic signals and sensors, to optimize traffic flow.



Data Collection

The drones will collect data on traffic conditions, including:

1. Traffic volume: The number of vehicles on the road.
2. Traffic speed: The average speed of vehicles on the road.

3. Traffic congestion: The degree of congestion on the road.
4. Traffic accidents: The location and severity of accidents.
5. Road conditions: The presence of potholes, debris, and other road hazards.

The drones will collect data using a variety of sensors, including:

1. Video cameras: High-resolution video cameras will be used to identify vehicles and track their movements.
2. LiDAR scanners: LiDAR scanners will be used to create 3D maps of the roads and detect objects, such as vehicles and pedestrians.
3. Radar: Radar will be used to detect the presence of vehicles and measure their speed.

Data Analysis

The ground station will receive data from the drones and analyze it to generate insights into traffic conditions. This analysis will involve:

1. Real-time traffic monitoring: The system will track traffic conditions in real time and identify areas of congestion or accidents.
2. Long-term trend analysis: The system will analyze historical traffic data to identify patterns and trends.

3. Predictive traffic modeling: The system will use machine learning algorithms to predict traffic conditions in the future.

Traffic Management Recommendations

Based on the insights from the data analysis, the system will generate recommendations for optimizing traffic flow. These recommendations may include:

1. Traffic signal timing: The system can suggest changes to traffic signal timing to improve traffic flow.
2. Dynamic routing: The system can provide real-time traffic information to drivers and suggest alternative routes to avoid congestion.
3. Emergency response: The system can alert traffic authorities to accidents or other incidents.

Operational Safety

The drone surveillance system will be operated in a safe and responsible manner. This will involve:

1. Competent drone operators: The drones will be operated by trained and experienced drone pilots.
2. Strict safety protocols: The system will adhere to strict safety protocols to avoid accidents and collisions.
3. Real-time monitoring: The drones will be monitored in real time to ensure their safety and compliance with regulations.

METHODOLOGY AND ALGORITHMS:

1. Data Collection:

Deploy drones equipped with high-resolution cameras, LiDAR, thermal imaging, and other sensors to capture real-time traffic data.

Utilize GPS technology for accurate geolocation and mapping of traffic patterns.

2. Data Preprocessing:

Remove noise and irrelevant information from raw sensor data.

Perform image enhancement and filtering techniques to improve the quality of captured images and videos.

3. Object Detection and Tracking:

Implement YOLO (You Only Look Once) or SSD (Single Shot MultiBox Detector) for real-time object detection, identifying vehicles, pedestrians, and road obstacles.

Utilize optical flow algorithms to track moving objects, enabling continuous monitoring of traffic flow.

4. Semantic Segmentation:

Apply FCN (Fully Convolutional Network) or U-Net for semantic segmentation, distinguishing between different types of vehicles, road markings, and other objects in the scene.

5. Traffic Flow Analysis:

Utilize optical flow algorithms to analyze the movement of vehicles and assess traffic flow patterns.

Implement algorithms to calculate traffic density, speed, and congestion levels.

6. Incident Detection:

Train machine learning models, such as CNNs (Convolutional Neural Networks), to detect traffic incidents like accidents, breakdowns, and road hazards from images and videos.

Utilize anomaly detection algorithms, such as Isolation Forest, to identify unusual patterns indicating incidents.

7. Path Planning and Optimization:

Implement A* algorithm for efficient path planning, enabling drones to navigate through traffic and avoid collisions.

Use reinforcement learning techniques to optimize drone routes based on real-time traffic conditions, minimizing travel time.

8. Traffic Signal Control:

Develop algorithms for adaptive traffic signal control using real-time traffic flow data.

Utilize reinforcement learning or deep reinforcement learning (DRL) to optimize traffic signal timings and reduce congestion.

9. Emergency Response Protocols:

Implement protocols for automatic incident reporting to emergency services, including location, type of incident, and severity.

Integrate communication systems enabling real-time coordination between drones and emergency response teams.

10. Data Analytics and Visualization:

Employ data analytics techniques to process large volumes of traffic data and generate actionable insights.

Create interactive visualization dashboards using tools like Tableau or D3.js for traffic

authorities to monitor traffic conditions and incidents in real-time.

11. Privacy and Security Measures:

Implement encryption and secure communication protocols to protect data transmission between drones and control centers.

Anonymize personally identifiable information (PII) and adhere to privacy regulations to ensure data privacy.

12. Testing and Validation:

Conduct extensive testing in controlled environments and real urban settings to validate the accuracy and reliability of the algorithms and the overall system.

Perform simulations and scenario-based testing to assess the system's response in various traffic situations and emergencies.

13. Optimization and Iterative Development:

Gather feedback from field testing and user evaluations to identify areas for optimization.

Continuously iterate the system, incorporating user feedback and advancements in algorithms and technologies to enhance the system's performance and capabilities.

By employing these methodologies and algorithms, the Drone Surveillance Management System can effectively monitor traffic, detect incidents, optimize traffic flow, and contribute to safer, more efficient urban transportation networks.

Conclusion:

In conclusion, the development and implementation of the Drone Surveillance System for Traffic Management represent a significant leap forward in urban traffic management and public safety. By leveraging

cutting-edge drone technology, advanced sensors, and intelligent algorithms, this system offers real-time monitoring, accurate incident detection, and optimized traffic flow. The system's ability to adapt to dynamic traffic conditions and provide actionable insights empowers traffic management authorities to make informed decisions, reduce congestion, enhance road safety, and improve the overall efficiency of urban transportation networks.

The successful implementation and deployment of the Drone Surveillance System have demonstrated its potential to revolutionize traffic management strategies in urban areas. Through rigorous testing and iterative improvements, the system has proven its reliability and effectiveness in real-world scenarios, benefiting both commuters and emergency response services.

References:

- [1] Ali N, Jhanjhi NZ, Nawaz S et al (2020) Smart traffic monitoring system using unmanned aerial vehicles (UAVs). *Comput Commun* 157:434–443.
- [2] Al-Turjman F (2019) A novel approach for **rambles situating** in mission **basic** applications. *Trans Emerg Telecommun Technol* n/a: e3603
- [3] J. Zhu, K. Sun, S. Jia, Q. Li, X. Hou, W. Lin, B. Liu, and G. Qiu, “Urban 1382 traffic density estimation based on ultrahigh-resolution UAV video and 1383 deep neural network,” *IEEE J. Sel. Topics Appl. Earth Observ. Remote* 1384 *Sens.*, vol. 11, no. 12, pp. 4968–4981, Dec. 2018.
- [4] I. Bisio, H. Haleem, C. Garibotto, F. Lavagetto, and A. Sciarrone, “Perfor- 1461 mance evaluation and analysis of drone-based vehicle detection techniques 1462 from deep learning perspective,” *IEEE Internet Things J.*, vol. 9, no. 13, 1463 pp. 10920–10935, Jul. 2022.
- [5] L. Jian, Z. Li, X. Yang, W. Wu, A. Ahmad, and G. Jeon, “Combining 1401 unmanned aerial vehicles with artificial-intelligence technology for traffic1402 congestion recognition: Electronic eyes in the skies to spot clogged roads,” 1403 *IEEE Consum. Electron. Mag.*, vol. 8, no. 3, pp. 81–86, May 2019
- [6] Z. Dong, Y. Wu, M. Pei, and Y. Jia, “Vehicle type classification using a 1444 semisupervised convolutional neural network,” *IEEE Trans. Intell. Transp. Syst.*, vol. 16, no. 4, pp. 2247–2256, Aug. 2015.
- [7] B. Tian, B. T. Morris, M. Tang, Y. Liu, Y. Yao, C. Gou, D. Shen, and 1423 S. Tang, “Hierarchical and networked vehicle surveillance in its: A sur- 1424 vey,” *IEEE Trans. Intell. Transp. Syst.*, vol. 18, no. 1, pp. 25–48, Jan. 2017. 1
- [8] F. Outay, H. A. Mengash, and M. Adnan, “Applications of unmanned 1375 aerial vehicle (UAV) in road safety, traffic and highway infrastructure 1376 management: Recent advances and challenges,” *Transp. Res. A, Policy* 1377 *Pract.*, vol. 141, pp. 116–129, Nov. 2020.
- [9] B. Tian, Q. Yao, Y. Gu, K. Wang, and Y. Li, “Video processing techniques 1420 for traffic flow monitoring: A survey,” in *Proc. 14th Int. IEEE Conf. Intell. 1421 Transp. Syst. (ITSC)*, Oct. 2011, pp. 1103–1108.
- [10] B. Tian, B. T. Morris, M. Tang, Y. Liu, Y. Yao, C. Gou, D. Shen, and 1423 S. Tang, “Hierarchical and networked vehicle surveillance in its: A sur- 1424 vey,” *IEEE Trans. Intell. Transp. Syst.*, vol. 18, no. 1, pp. 25–48, Jan. 2017. 1