

Enhancing Oil and Gas Exploration and Development: The Role of Remote Sensing

V.V. Srimannarayana¹, Veera Venkatesh. G²,

¹ Assistant Professor, Department of petroleum technology, Aditya university, surampalem, AP, India.

² Student, Department of petroleum technology, Aditya university, surampalem, AP, India.

Email: veeravenkateshganja@gmail.com

Abstract: The oil and gas industry are getting weaker in terms of exploration and development; it demands a new generation of game-changing solutions as far as resource extraction is concerned with environmental footprints. Remote sensing technology has become an essential facilitator in this mission by giving detailed spatial data and information to support decisions. This article looks at the diverse ways in which remote sensing is used to contribute to oil and gas exploration, from geological mapping and resource assessment through environmental monitoring to regulatory compliance. Using satellite, airborne and geophysical data to identify the best drilling locations, conduct hydrocarbon potential assessment and monitor any environmental consequences is possible with modern technology its need for ground surveys and exploratory drilling. Remote sensing is also playing a key role in exploration activity and EOR by monitoring surface deformation. In the end, use of remote sensing does more than just make operations easier and lowers operational costs in the oil and gas industry and supports environmentally and risk mitigation.

Keywords: Oil and Gas Exploration, Geological Mapping, Environmental Monitoring, Drilling Optimization, Remote sensing

1. Introduction:


The most important technology-based branches of geography are the Remote sensing. Refers to the process of acquiring information about an object or a process without making physical contact declaration, usually with satellites. Overview of Oil and Gas Exploration and Development the aim is locating and extracting hydrocarbons from earth. Briefly explains history and current methods of oil and gas in global energy and challenges in exploration finding the operational risks and reducing environmental impact and finding new reserves. Offers immense utility from geological formations to surface features and environmental conditions. Now, with the integration of remote sensing to exploration strategies companies can have a better understanding of subsurface resources that leads them towards informed decision-making is technological advancements in the field is plays an important role in oil and gas exploration and development sector.

Introduction of remote sensing is technology used to gather information and understand the remote sensing of satellite imagery, aerial survey and key technologies used in remote technologies are lidar, radar, multispectral imaging. The role of remote sensing can identify the geological formations. Criteria for selecting drilling sites using geospatial analysis.

2. Evolution of remote sensing:

Evolution of remote sensing has transformed of analyze the information surface and subsurface. Early aerial photography was used in the 18th century for primarily uses for military and mapping purposes. While using ballons and kites is helpful for capturing photos.

- By advanced the early 1920s aircraft used for aerial photography this method is usually on visible light for mapping.
- In 1960s multispectral scanning uses to senses the capture the images application of land cover classification and in middle of 1970s to 1980s radar and lidar as while radar as utilizes the waves to measures the distances and creating images in all conditions.
- And lidar to measures the distances to earth surfaces it will be providing the high topographical data. And upgrade with new satellite technology advanced equipped with sensors while thermal and optical for continuous observing earth.
- In the 2000s we used real-time monitoring and combining remote sensing data with geographic information system (GIS) for enhancing spatial analysis. It impacts the real-time data and certain decision making.
- in 2010s advanced the machines learning and artificial intelligence analyze the large amount of data improves the accuracy of land and continuously environmental monitoring.



- **Hyperspectral Imaging:** Captures data across hundreds of narrow spectral bands, provides allowing for detailed material Identification.

Applications: Mineral mapping, vegetation health assessment, and contamination detection.

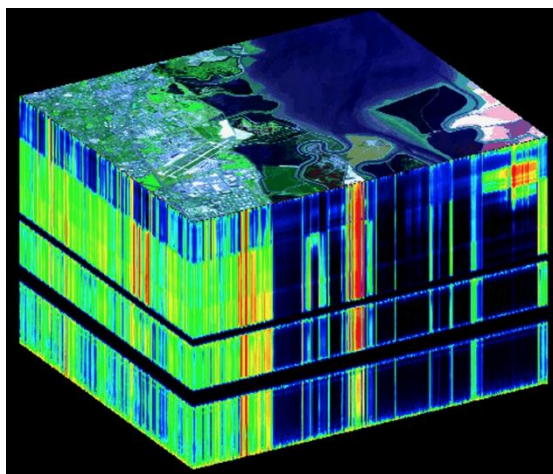


Fig 3. Hyper spectral imaging

- **Synthetic Aperture Radar (SAR):** Uses advanced radar techniques to create high-resolution images regardless of weather and images of subsurface structures.

Applications: Monitoring urban development, detecting land subsidence, and assessing disaster impacts.

- **Unmanned Aerial Vehicles (UAVs):** Drones equipped with cameras and sensors for high-resolution, localized data collection while capture detailed aerial imagery.

Applications: Precision agriculture, environmental monitoring, and infrastructure inspections.



Fig 3.1 Unmanned aerial vehicles (UAVs)

- **Cloud-Based Remote Sensing Platforms:** Utilizes cloud computing for storage and processing large amount data of remote sensing.

Impact: Facilitates collaborative research and quick access to vast datasets, enhancing analytical capabilities.

- **Geospatial Big Data Analytics:** Combines remote sensing data with social media, IoT, and other data sources for comprehensive analysis.

Applications: Disaster response, urban planning, and environmental change assessment.

- **Integrated Systems and Internet of Things (IoT):** Combines remote sensing with IoT devices for real-time monitoring and data collection. And provide a wealth of data it can help identify the improvement and development process.

Applications: Smart agriculture, climate monitoring, and resource management.

4. Brief History and Current Significance Of Oil And Gas In Global Energy:

19th Century: Thus, at a time in 1859, a group of Pennsylvanians choose the wrong to dig a well to find oil and they hit the jackpot. This was like the first big step in the whole oil industry, oil was so fantastic after that because first, it was just an icky sticky mess that came out of the earth, but an energetic smarty pants made the internal combustion engine, and then it got a lot of uses, but it was more than that.

Early 20th Century: Then, we fast-forward to the time when people discovered these huge oil reserves in Texas and the Middle East. It was just like winning the energy lottery. Suddenly, this was the era of the dominance of oil in cars, tanks, and planes, among others. Also, we shouldn't forget World Wars. Oil was so vital that it was fighting with the power in being the VIP guest at the parties mentioned.



Fig 4.1 History of plain aerial photography




Fig 4.2 Plain capture of aerial image

Mid-20th Century: In about 1960, a group of well-oiled countries came together and founded a club called OPEC. You know, it was the OPEC members who were the popular ones in the global oil scene, so they decided to rule the playground. What is more, there came this oil crisis that happened in 1973, which basically demonstrated to everyone that if you base your success too much on oil, you may as well be left to the whims of the oil oligarchs.

Energy Demand: Oil and natural gas, being the most significant energy source in the world, have remained the backbone of treatments for almost half of the world's energy consumption. They are the most vital for the transportation sector, heating purpose, and the current transformation and export of the generated electricity.

Economic Impact: Most of the economies that are export-oriented, especially the Middle East economies, rely heavily on the export of oil and gas. One of the aspects is the oil price- fluctuations in its prices cause significant repercussions at national and international levels.

Transition to Renewables: As more and more nations adopt measures to reduce global warming, the emission of greenhouse gases by using oil and gas is on the checklist. The following step is to replace the old technologies of oil and gas with the improved ones of renewable energy still, since oil and gas have the concrete infrastructure and technologies, they remain relatively important.

Geopolitical Influence: Oil and gas resources play a crucial role in the shaping of international relations and directing the balance of alliances, conflicts, and economic policies.

4.1 Theory Framework:

Theory application of Remote sensing in the exploration and extraction as well as monitoring of oil and gas is theoretically broken into components. Early Exploration Stage (1960s-1980s): Aerial Photogrammetry and Satellite Imagery: These involve simple aerial and space photographs that depict the large-scale geological features, faults as well as sedimentary basins.

Data Integration and Advanced Imaging (1990-2000s): Is Multispectral and Hyperspectral Imaging The advanced sensors would now take images across several wavelength ranges, thus, determine rock and soil types plus the health of the vegetation as an indicator of the presence of hydrocarbon.

High-Resolution Satellite and UAV Technologies (2010s):

High-Resolution and High-Frequency Imagery: New satellite missions offered more resolution and better frequency for imagery, and therefore provided near-real time monitoring of oil infrastructure

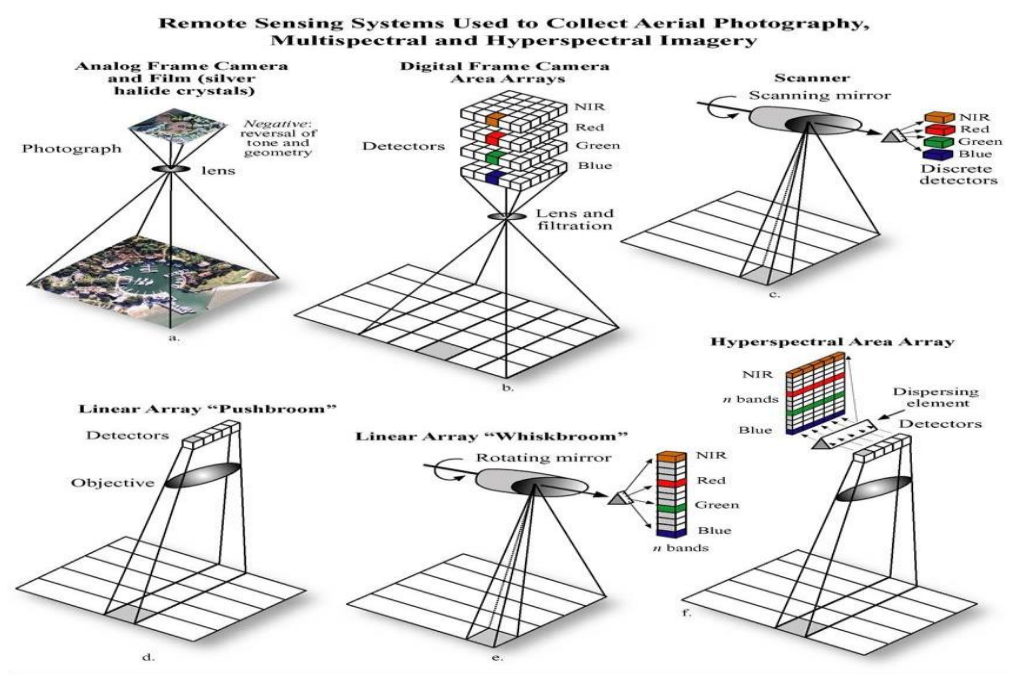


Fig 4.1 Multispectral and Hyperspectral imagery

- I. Unmanned Aerial Vehicles: Drones proved invaluable for providing a close-up view of hard-to-access areas, specifically for offshore and remote areas.

Theory in Environmental Science: Understanding the environmental impacts of exploration actions. Instead, this article provides illustrative examples of how remote sensing can be used for broader monitoring of environmental changes, permitting sampling at numerous points in time resulting in a more immediate knowledge about potential adverse actions on ecosystems.

- Land Use Change Detection: Monitors environmental impacts due to exploration activities, helping companies comply with regulations and improve sustainability practices.

- Pollution Tracking: Remote sensing technologies can quickly identify and assess oil spills and other pollutants, enabling rapid response efforts.

4.2 Development Phase Of Using Remote Sensing Oil And Gas:

The development stage of remote sensing technology within the oil and gas industry has modified significantly throughout time, thus enhancing the exploration processes, production methods, and environmental monitoring. This is a tutorial of its significant stages are:

1. Exploration phase of geological surveys: Aerial Photography the inception of aerial photography was in the early remote sensing times, and it was one of the efforts of finding geological formations and surface features together with oil and gas deposits. Basic Satellite Imagery: Satellite imagery was the provision of basic satellite images to detect geological formations and with the coverage of earth's surface. This phase of spectral analysis is the differentiation of various surface materials.

2. Site Assessment and Feasibility Geophysical Surveys: The use of radar and LiDAR for terrain assessment and detection of suitable bore sites that will have minimal impact on the environment. Environmental Monitoring: Remote sensing technologies were very first utilized for the estimation of environmental conditions and monitoring of potential environmental impacts before the start of drilling activities.

3. Development and Production Real-time Monitoring: Monitoring of drilling activities, infrastructure development and logistics by using satellite and aerial imaging technology (land grabbing, road construction, pipe design, pipe running) are included in this phase. It covers also monitoring road and pipeline construction. Adding Asset Management: Remote sensing data was utilized as a part of managing production facilities and optimizing resource extraction through monitoring for leaks or other operational inefficiencies.

4. Environmental and Regulatory Compliance Impact Assessments: The current implementation of remotely sensed tools made possible the environmental assessment that the continuous processes of land use on companies were all monitored thus, companies were able to correct the land if it was damaged or trees were cut. Those practices are following the environmental regulations. Spill Detection and Response of Oil spills and other environmental hazards are quickly revealed using satellite images and radar technologies, so the response to environmental threats can be made in a timely way.

5. Post-Production and Decommissioning:

Monitoring Decommissioning Sites: By being incorporated into remote sensing; the reparation of production sites which are no longer producing oil, the control of the waste, the monitoring of the success of the effort to bring the environment back to its original state, and the monitoring of the progress of rehabilitation. All these tasks are part of the long-term employment of remote sensing technology. Long-term Environmental Monitoring: Remote monitoring of various impacts, such as sinking or contamination, is used to evaluate long-term issues.

4.3 Reservoir management and data integration analysis:

Production Monitoring is used to Surface changes in space and time to help to know how the reservoir is doing, which means that extraction strategies can be optimized, and resources managed better. Land Subsidence Monitoring is used to ground movements that ensue from extractive activity and provides essential information for planning and environmental management.

Geographic Information Systems (GIS) is the integration of remote sensing data with other geological and hydrological datasets to explore and analyze in detail, thus enhancing exploration strategies. Machine Learning and AI is the Advanced analytics can process large volumes of remote sensing information, identify patterns, and raise the accuracy in resource estimation.

4.4 Advantages of remote sensing petroleum industry:

1. Cost and effectiveness and safety:

Reduced Exploration Expenses is remote sensing for exploration of high potential regions reduces costs associated with other more labor-intensive exploration methods. Enhanced Safety is Remote sensing reduces extensive fieldwork, thus eliminating risks, which are generally coupled with the work processes connected with exploration in dangerous areas or distant locations.

2. Enhanced Data Collection High-Resolution Imagery: Provides data that gives in-depth features and information over vast areas, thereby aiding in the creation of geological maps and site assessment. Multi-Spectral and Hyperspectral Analysis: Brings about the possibility of pinpointing the specific materials and conditions that are not seen in the traditional bands; therefore, they provide data that enhances the decision-making skill of explorers that cannot be otherwise obtained.

3. Real-Time Monitoring Operational Oversight: Implements remote monitoring capabilities that track down critical data on drilling sites, the output sites of the production process, and the transportation routes, thus gaining operational efficiencies, thus saving costs and time. Rapid Response to Incidents: Provides visual information on leaks, spills, or any other emergencies such as fire disturbing the environment in the water, it also follows through with the procedures that maintain order in the environment.

4. Environmental Management Ecosystem Monitoring: This system is used to gather both data from platforms through satellite sensing and robotic arms, and the data which is from dampers, and other equipment used in the industry. Biodiversity Assessments: These assessments are useful in finding the reasons for changes to the biodiversity of the species in different ecosystems and what methods can be implemented to save or even increase the species.

5. Safety and Risk Management Hazard Identification: New releasing adds hazards into the pool of risks and, therefore, it cannot be fully controlled, sometimes leading to risk increases, up to 50%. Natural Disaster Monitoring: The government maintains a network of stations that provide data to centralized systems in order to analyze risk and thus forecasts of natural disasters such as floods, landslides and so on can be produced.

6. Improved Decision-Making Data Integration: Interweaves data from a vast collection of sources (satellites, installations, and ground-based tools) to make up a common geo-information system, thus serving the purpose of strategic planning. Predictive Analysis: Predicting of production trends and forecasting of possible challenges are made possible with predictive analytics; therefore, decision-making can be based on this instead of best guesses.

7. Accessibility and Coverage Remote Areas: The complex algorithm makes it possible for companies to dispatch scouts out to remote locations in search of geologic ore deposits and geological materials for the applications of geophysical methods. Global Reach: Offers secure and flexible multi-tasking of entire operations through the whole planning, employing, and transferring of the data across worldwide remote operation systems.

8. Long-Term Monitoring Change Detection: The landfill is the only place that experiences differential subsidence because the body of a landfill is of varying degrees of strength and sticks to the ground in an unpredictable manner due to the density of the waste type it contains. Post-Decommissioning Assessment: The BLAST system is another HMD that can be used to implement the dangerous application of touch, mimicking physical objects cutting against and slightly injuring the patient.

4.5 Challenges and limitations:

Data Interpretation Complexity: in the Oil and Gas sector, Remote Sensing requires a very specific, in-depth technical knowledge. The remote sensing professionals are required to know the remote sensing techniques, geospatial analysis, and should master the specific geological contexts related to oil and gas exploration. As a result of the complexity in the process, there may arise problems in correctly identifying the reserves and drilling locations, which may lead to costly mistakes in the future.

Initial Costs of Technology: The shift to adopting remote sensing technology for oil and gas exploration requires a large outlay of initial funds. It mainly comprises the procurement of high-resolution satellite images, advanced sensors, specific software for data processing, and electricity supply to operate the servers. For small firms or start-ups, the tie-up of this expenditure amounts to a big obstacle and is a challenge that may be a barrier to the correct use of remote sensing technology. This may result in challenges because the smaller the company is, the more the financial constraint can be a barrier for rapidly unlocking the beneficiaries tied to the development of such rests of the economy.

Environmental Factors: Environmental factors play a critical role in the success of a remote sensing project in oil and gas exploration. The presence of cloud cover can impede remote sensing technology and make further satellite operations very difficult. Weather conditions might cause problems with data collection and reduce the quality of the data further. Moreover, since vegetation is one of the most dominant features (by biomass) on the earth's surface, its dense cover can be another issue for the sensors' effectiveness, thus complicating the endeavor of supplementing the fuels. In addition, if vegetation is so dense that it limits the effectiveness of sensors, it becomes difficult to distinguish precisely where oil and gas reserves are located. To overcome these obstacles, the process must be repeated, leading to higher costs and longer project timelines.

4.6 Future trends and innovations:

Artificial Intelligence and Machine Learning:

The application of AI as well as machine learning is making way for the remote sensing sector to undertake data analysis automatically. This leads to the quicker and more accurate interpretation of huge amounts of data; thus, the result is real-time decision-making and enhanced predictive capabilities in fields such as agriculture, environmental monitoring, and disaster response.

Integration with Geophysical Data:

The use of a multi-dimensional approach that combines remote sensing and seismic and geophysical data provides a better understanding of the geological structures in various cases. This integration of diverse approaches elevates the exploration of the planet's natural resources, localization of alternative waste disposal sites, and controlling pollution since it enables the engineer to gain a comprehensive knowledge of the subsurface conditions.

Increased Use of Unmanned Aerial Vehicles (UAVs):

UAVs are more and more preferred as tools of remote sensing due to their adaptability to different tasks and their pinpoint precision. The applications they enable are very wide, such as the tracking of very inaccessible areas, high-resolution image capture and data collection in hazardous environments, and the processing of agricultural/urban spatial mapping. For the latter application, they are more and very useful especially for the estimation of features like track widening and crowd spreading using them.

4.7 Case Studies on Remote Sensing in Oil and Gas Exploration:

1: Remote Sensing in Offshore Exploration So, the growth of remote sensing technologies offshore in the oil and gas industry has brought an entirely new experience in the field. For example, satellite images and aerial surveys are employed in seabed mapping and are used to differentiate viable drilling consequences. One of the remarkable cases is the use of synthetic aperture radar (SAR) to detect oil spills, which in turn allows businesses to dive in to solve the potential spills quickly and hence secure the prevention of such issues. This tool not only maximizes exploration efficiency, but it also supports environmental protection by speedily dealing with leaks by contingency subprocesses.

2: Application in Desert and Mountainous Terrains

The use of satellite technology has been a great boon to exploration in regions such as deserts and mountains. One example from the Middle East is the application of multispectral satellite imagery to detect the subsurface geological structures that represent the oil reserves. The geologists achieved the goal of finding the best drilling locations through the examination of the surface reflectance data which was the steppingstone to walking around the problem of rough terrains and increased costs of exploration.

3: Environmental Impact Reduction with the Help of Remote Sensing Technologies

The usage of remote sensing in the covering up of the environmental problems occurring from the oil and gas exploration is priceless. A leading example is to use remote sensing for lands changing and evaluation of the ecosystem in areas being drilled. For instance, in the Amazon rainforest, companies have implemented satellite monitoring to check deforestation and habitat fragmentation. This information leads because of better management practices and compliance with environmental regulations and, thus, the companies truly show their loyalty to sustainable exploration.

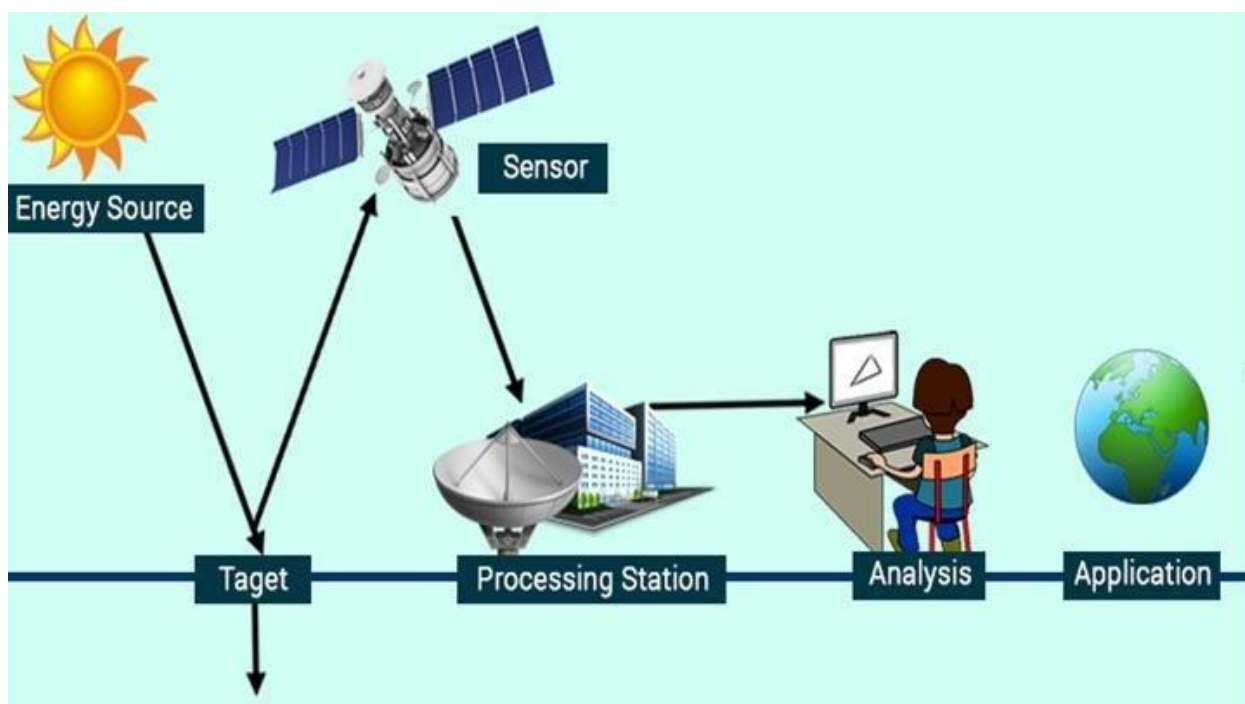


Fig 4.2

Overview of remote sensing

5. Conclusion:

It is changing the face of oil and gas exploration and development by giving crucial insights about increasing efficiency, accuracy, and sustainability. Companies can better identify available resources by using satellite images and applying some level of spectral analysis and GIS integration; monitor environmental impact; and optimize extraction strategies. These innovations in addition to saving cost and improving safety as well as the uses of UAVs and the integration of remote sensing with geophysical data by companies both in estimating the resources. As the sector keeps growing so will importance that remote sensing will assume in such times, and innovations in the 3D satellite imaging, data analysis tools better quality and remote sensing techniques as the industry progress to be more eco-friendly in future which can ensure economic viability while demonstrating ecological stewardship in oil and gas operations.

References:

1. Wagner, W., & H. J. P. Schumann. (2012). *Remote Sensing of the Environment: An Earth Resource Perspective*. 2nd Edition. Prentice Hall. A comprehensive resource on remote sensing applications, including in natural resource management.
2. González, J. A., & Pérez, A. J. (2015). "Remote Sensing Applications for Oil and Gas Exploration." *Remote Sensing*, 7(7), 8510-8535. A detailed review of how remote sensing technologies are applied in the oil and gas sector.
3. Lillesand, T., Kiefer, R. W., & Chipman, J. W. (2015). *Remote Sensing and Image Interpretation*. John Wiley & Sons. A foundational text covering remote sensing principles, with applications in resource exploration.
4. Chuvieco, E. (2016). *Fundamentals of Satellite Remote Sensing: An Environmental Approach*. CRC Press. Discusses the principles and applications of remote sensing in various fields, including energy exploration.
5. International Energy Agency (IEA). (2021). "Oil and Gas Industry Outlook. Provides insights into industry trends, including technological advancements in exploration and production.
6. Mogaji, K. A., & Adebayo, A. A. (2018). "The Role of Remote Sensing in Oil and Gas Exploration: A Review." *Energy Sources, Part B: Economics, Planning, and Policy*, 13(1), 57-66. Explores various remote sensing techniques and their contributions to oil and gas exploration.
7. Geospatial World. "The Impact of Remote Sensing on Oil and Gas Exploration." [Link](#). Discusses current trends and the impact of remote sensing technologies on exploration activities.