

HORIZON DETECTION using Machine Learning

M. Nandini 2111cs020295@mallareddyuniversity.ac.in V. Narendra Kumar 2111cs020296@mallareddyuniversity.ac.in Mohammed Nashat Sadat 2111cs020297@mallareddyuniversity.ac.in M. Navadeep Reddy 2111cs020298@mallareddyuniversity.ac.in A. Sneha 2111cs020299@mallareddyuniversity.ac.in A. Navaneeth Rao 2111cs020300@mallareddyuniversity.ac.in

Dr. G. Gifta Jerith Department of CSE (AI&ML) MALLA REDDY UNIVERSITY HYDERABAD

Abstract: This project focuses on utilizing machine learning techniques for horizon detection, with applications ranging from planetary rover localization to flight control and port security. Traditional methods like GPS are unavailable in certain scenarios, making horizon detection a critical visual cue for precise position and orientation estimation. The proposed approach involves Canny edge detection, followed by the classification of edges as either "horizon" or "non-horizon" using a Support Vector Machine (SVM) trained on ground truth data and SIFT (Scale-Invariant Feature Transform) features. When applied to new images, this process identifies a consistent horizon line, offering a robust and adaptable solution for addressing \complex real-world challenges.

1. INTRODUCTION

Horizon detection plays a crucial role in various applications, including detecting ships on the horizon, ensuring precise flight control, and enhancing port security. The term refers to the identification and analysis of the visual boundary between the Earth and the sky, commonly known as the horizon line. This process involves advanced technologies and algorithms that enable automated systems to interpret and respond to visual cues on the horizon.

2. LITERATURE REVIEW

The literature review aims to provide an overview of existing techniques and methodologies related to horizon detection using machine learning. Several approaches have been explored in the literature, each with its strengths and limitations.

Recent advancements in deep learning have shown promise in horizon detection. Convolutional Neural Networks (CNNs) and other deep learning architectures have demonstrated the ability to automatically learn hierarchical features from raw image data, making them well-suited for horizon detection tasks.

Transfer learning techniques, where pre-trained models are fine-tuned for horizon detection, have gained popularity. Leveraging pre-trained models on large datasets can enhance the performance of horizon detection algorithms, especially when dealing with limited annotated data.

Some studies approach horizon detection as a semantic segmentation problem, where the goal is to classify each pixel in the image as belonging to the sky or ground. This allows for a more detailed understanding of the scene.

I



The choice of datasets for training and evaluation is crucial. Researchers have used datasets with varying environmental conditions, camera perspectives, and image resolutions to assess the generalization capabilities of horizon detection models.

3. PROBLEM STATEMENT

Autonomous systems, ranging from unmanned aerial vehicles (UAVs) to ground-based robots, heavily rely on accurate perception of their surroundings for safe and efficient navigation. One critical aspect of scene understanding is the detection of the horizon, as it serves as a fundamental reference line for orientation and navigation. Traditional computer vision methods for horizon detection often struggle with variations in lighting conditions, diverse landscapes, and complex scenes.

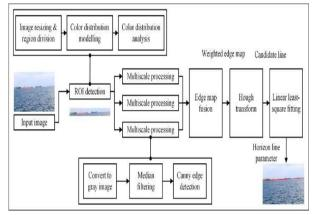
Variability in Environmental Conditions: Images may be captured under diverse lighting conditions, including dawn, dusk, and varying weather conditions. The horizon detection system should demonstrate resilience to changes in illumination and environmental factors.

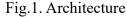
- 1. Complex Scene Composition: Natural landscapes can be intricate, featuring irregular terrains, structures, and objects. The horizon detection model must be able to distinguish between the sky and ground even in cluttered scenes with overlapping elements.
- 2. Real-Time Processing: For deployment in autonomous systems, the horizon detection algorithm should operate efficiently in realtime. This involves optimizing computational resources to ensure timely and responsive decision-making during navigation.
- **3. Generalization Across Domains:** The developed model should generalize well across different environments, making it adaptable to various scenarios such as urban landscapes, agricultural fields, and natural terrains.
- 4. Integration with Sensor Fusion: To enhance overall perception, the horizon detection system

should seamlessly integrate with other sensor modalities, such as LiDAR and inertial sensors, to provide a comprehensive understanding of the surroundings.

The successful development of an accurate and efficient horizon detection system will significantly contribute to the autonomy and reliability of robotic systems operating in dynamic and challenging environments.

4. SYSTEM DESIGN





5. METHODOLOGY

Data Collection: Gather a diverse set of images representing various scenarios where horizon detection is relevant. Ensure the dataset includes different lighting conditions, weather conditions, and types of environments.

- Data Preprocessing: Resize images to a standard resolution. Apply color correction or enhancement techniques if necessary. Annotate images with the ground truth horizon line. This can be a manual process or facilitated with annotation tools.
- **2. Data Splitting:** Divide the dataset into training, validation, and test sets. A common split is 70-15-15 or 80-10-10, respectively.
- **3. Model Selection:** Select a neural network architecture suitable for image processing. Convolutional Neural Networks (CNNs) are commonly used for computer vision tasks. You may choose a pre-trained model (e.g., from the

International Journal of Scientific Research in Engineering and Management (IJSREM)Volume: 07 Issue: 12 | December - 2023SJIF Rating: 8.176ISSN: 2582-3930

ImageNet dataset) and fine-tune it for horizon detection.

- 4. Model Design and Implementation: Create the architecture of the neural network, including convolutional layers, pooling layers, and fully connected layers. Output layer should represent the probability or position of the horizon. Specify the loss function (e.g., mean squared error) and optimizer (e.g., Adam). Choose evaluation metrics (e.g., mean absolute error) to assess model performance.
- **5. Model Training:** Train the model using the training dataset. Adjust model weights to minimize the defined loss function.

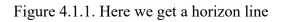
Validation: Validate the model on a separate validation set during training to prevent overfitting. Adjust

hyperparameters as needed.

- 6. Model Evaluation: Evaluate the trained model on the test set to assess its generalization to new, unseen data. Analyze metrics like accuracy, precision, recall, or F1 score. If the performance is suboptimal, consider finetuning the model, adjusting hyperparameters, or collecting more data.
- 7. **Deployment:** Once satisfied with the model's performance, deploy it for horizon detection in real-world scenarios. Integrate the model into the desired application or system.
- 8. Monitoring and Maintenance: Continuously monitor the model's performance in production. Address any issues that arise, such as changes in data distribution or model degradation.
- **9. Iterative Improvement:** Gather additional data and continuously iterate on the model to improve performance. Consider incorporating user feedback for refinement. Remember that the success of a horizon detection model depends on the quality and diversity of the dataset, the choice of an appropriate model architecture, and the effectiveness of the training process. Additionally, ongoing monitoring and maintenance are crucial for

ensuring the model's continued accuracy in realworld scenarios.

6. RESULTS:



CONCLUSION

In conclusion, the Horizon detection plays a crucial role in the navigation and control systems of both flights and ships. Accurate and reliable horizon detection is essential for maintaining

stability, ensuring safety, and enabling autonomous operations in these transportation modes. For aircraft, horizon detection is vital for autopilot systems, attitude control, and navigation. It allows the aircraft to maintain the desired pitch and roll angles, ensuring a stable and controlled flight. Additionally, accurate horizon detection contributes to improved situational awareness for

pilots, especially during adverse weather conditions or low visibility. In the maritime domain, ships heavily rely on horizon detection for navigation and course keeping. Horizon detection becomes even more critical during nighttime or in challenging maritime environments International Journal of Scientific Research in Engineering and Management (IJSREM)

Volume: 07 Issue: 12 | December - 2023

SJIF Rating: 8.176 ISSN: 2582-3930

FUTURE ENHANCEMENT a.

Deep Learning Architectures:

- Explore more advanced deep learning architectures such as attention mechanisms, transformer models, or capsule networks to capture complex patterns in horizon detection. **b. Data Augmentation Techniques:** - Implement advanced data augmentation techniques to diversify your training dataset, such as random rotations, scaling, and brightness adjustments. This can help the model generalize better to various environmental conditions. **c. Transfer Learning:**

- Leverage pre-trained models on large datasets (e.g., ImageNet) and fine-tune them for horizon detection. Transfer learning can enhance performance when you have limited annotated horizon images.

d. Ensemble Models:

- Combine predictions from multiple models or different architectures to create an ensemble model. This can help improve overall accuracy and make the system more robust. **e. Attention Mechanisms:**

- Integrate attention mechanisms into your model to allow it to focus on relevant regions in the image. This can be particularly useful when dealing with complex scenes. **f. Hyperparameter Tuning:** - Optimize hyperparameters systematically using techniques like grid search or random search. Tuning hyperparameters can significantly impact the performance of your model. **g. Semantic Segmentation:** - Consider using semantic segmentation techniques to precisely delineate the horizon line. This can provide a more detailed understanding of the image and improve accuracy.

REFERENCES

[1] T Fabio Cozman and Carlos E. Guestrin:

"Automatic Mountain Detection and Pose Estimation for Teleoperation of Lunar Rovers." ICRA, 1997.

[2] Sergiy Fefilatyev, Volha Smarodzinava,

Lawrence O. Hall, and Dmitry B. Goldgof: "Horizon Detection Using Machine Learning Techniques." ICMLA, 2006.

- [3] D. G. Lowe: "Distinctive Image Features from Scale-Invariant Keypoints." International Journal of Computer Vision, 2004.
- [4] Stepan Obdrzalek and Jiri Matas: "Object

Recognition Using Local Affine Frames on Maximally Stable Extremal Regions Toward Category-Level Object Recognition." LNCS 4170, 2006.

[5] Byung-Ju Kim, Jong-Jin Shin, Hwa-Jin Nam, and Jin-Soo Kim: "Skyline Extraction using a Multistage Edge Filtering." World Academy of Science, Engineering and Technology 55, 2011. [6] Georges Baatz, Olivier Saurer, Kevin Koser, and Marc Pollefeys: "Large Scale Visual GeoLocalization of Images in Mountainous

Terrain." ECCV, 2012.