

Planning For Resilience: Examining Gaps in Cyclone Preparedness and Impacts on Marginalized Communities in India's East coast cities

Pravash Ranjan Rout¹, Ar. Mahima Thussu²

¹ M.U.R.P Student, Faculty of Architecture & Planning AKTU, Lucknow, India ² Assistant Professor, Faculty of Architecture & Planning AKTU, Lucknow, India

______***_____

Abstract - Cyclones and associated storm surges pose a major threat to coastal communities in India, especially along the Bay of Bengal where their intensity is higher. This paper examines cyclone resilience planning in four coastal cities - Visakhapatnam, Puri, Rameshwaram, and Velankanni. A multi-dimensional analysis is undertaken to focus on disaster preparedness, tourism economy contributions, socio-economic inclusion, and sustainability principles. The key objective is to study the integration of cyclone resilience with equitable, tourism-based development to strengthen vulnerable communities through conceptual modeling.

The research methodology employs a mixed methods approach combining literature review, secondary data analysis of resilience infrastructure and tourism statistics, and conceptual model development. Findings highlight continued infrastructure and preparedness gaps alongside persisting socio-economic disparities limiting resilience access for marginalized groups. While progress is visible on early warnings, shelters, and evacuations, constraints exist regarding storm-proofing of amenities, customized enterprise support, secure housing, and risk financing tools.

The study concludes that resilient, sustainable outcomes require planning processes that engage tourism-dependent communities through bottom-up participation. Coupled with hazard-resilient land use standards, customized livelihood protection schemes, resilient affordable housing programs, and coherent governance; tourism-centric coastal cities can enhance capacities to absorb cyclone impacts and enable inclusive rebuilding.

Key Words: Cyclone resilience, Coastal city planning, Socioeconomic vulnerabilities, Tourism economies

1. Introduction

Extreme weather events like cyclones, storm surges, and floods pose major challenges to the sustainable development, resilience and climate adaptation capacities of coastal cities in developing nations. With over 250 million inhabitants, Indian coastal urban centers have witnessed amplified threats from intensifying cyclones, economic damages and loss of lives (Revi et al, 2022). Impacts disproportionately affect marginalized communities like fishing settlements and religious tourism-based economies shaped by socio-economic disparities. Integrating cyclone resilience with tourism-centric growth necessitates planning processes addressing these multi-dimensional concerns.

This paper undertakes conceptual modeling examining interactions between cyclone risk preparedness, tourism contributions, and socio-economic inclusion across coastal cities. The analysis focuses on religious tourism destinations along Bay of Bengal facing cyclone hazards like Visakhapatnam, Puri, Rameshwaram and Velankanni. Adopting a mixed methods approach, the "cyclone resilience" planning status is assessed through preparedness components like early warnings, shelters, and land use adaptations. Coastal city planning interactions with storm surge risks are studied by analyzing exposed populations and protective ecosystems. The tourism economy footprint is mapped through secondary statistics on visitor arrivals, infrastructure investments, and disaster impacts. Socio-economic vulnerabilities among informal workers, vendors or fishing communities are highlighted using census data analytics and policy document reviews.

Sustainable development necessitates participatory planning allying hazard mitigation with secure livelihoods, affordable housing, and social protection priorities of tourism-reliant populations. Outcomes showcase continued gaps in climateproofing critical amenities, housing programs for low-income groups and small enterprise support schemes. Integrated planning processes allying cyclone mitigation with secure livelihoods, resilient affordable housing, and social protection priorities of tourism-dependent communities through their participation.

2. Background

Coastal cities exemplify the frontlines of climate change hazards with over 440 million people concentrated in lowlying areas facing amplified threats (MoEFCC, 2019). Studies project greater human settlement in these regions with nearly 40% of India's population set to inhabit coastal centers by 2025, equivalent to 500 million people (Masruroh et al, 2022; Revi et al, 2022). Density spikes converging with rising sea levels and tropical cyclone intensity, translated to a tripling of extreme weather event frequency over North Indian Ocean sub-basins since 1970 (UNDRR GAR, 2022).

Urban hubs along the Bay of Bengal like Visakhapatnam or Puri face further amplified onslaughts from cyclones and storm surges which have intensified by 18% per decade (Revi et al, 2022). Post-disaster evidence showcases prolonged devastation and economic impact totaling US\$87 billion in climate-induced losses for India from 1998 to 2018, severely



hindering sustainable development goals for marginalized coastal communities (UNDRR GAR, 2022). Fishing settlements and religious tourism-based economies exemplify socioeconomic disparities exacerbating uneven access, with over 40% of fisherfolk subsistence or trafficking risk (Bhatt et al, 2022).

Their vulnerability necessitates "comprehensive risk assessment and multi-hazard early warning systems" able to resolve cyclone detection challenges, alongside "substantial risk reduction and risk transfer measures" as per the Sendai Framework priority areas (UNDRR, 2015). Integrated frameworks balancing cyclone resilience alongside sustainable rebuilding of inequitable tourism economies could illuminate inclusive planning directions for coastal cities globally facing analogous scenarios.

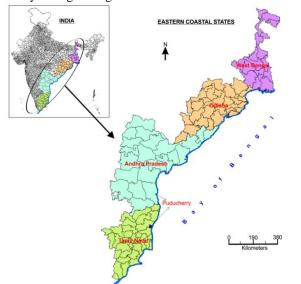


Figure 1 Vulnerable eastern coastal states

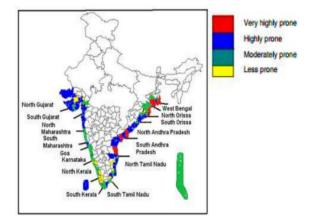


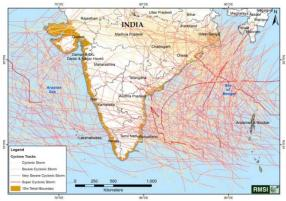
Fig.1: Cyclone hazard prone districts of India based on frequency of total cyclones, total severe cyclones, actual/estimated maximum wind strength, PMSS associated with the cyclones and PMP for all districts

Figure 2 Proneness to cyclone across coastal states of India

The term 'Cyclone' is used globally to cover tropical weather systems, in which winds equal or exceed the minimum of 34 knot (62 kmph) (Mohapatra 2015). 80% of the cyclones affected in India made its history in the eastern coast alone (Fitchett and Grab 2014)

East coast of India is experienced nearly 308 cyclones affected in the east coast between 1891 and 2000; among

them, 103 cyclones were severe (Rao et al. 2007; Mohapatra 2015; Suchitra 2015)



igure 1-1: States'/UTs' coastal Talukas with land area falling up to the 10 m MSL limit along with cyclone tracks

Figure 3 States coastal areas falling up to 10m MSL limit along with cyclone tracks

State	Districts	No. of severe Cyclones	Total No. of Cyclones	Wind Speed in knots	PMSS in metres	PMP in cm
West Bengal	South 24- Parganas	16	29	115	12	52
	Medinipur	10	22	115	13	56
Orissa	Balasore	5	28	75	11	60
	Puri	6	17	140	8.5	60
	Bhadrak	4	17	65	9.5	60
	Jagatsinghpur	4	17	140	6.5	60
	Ganjam	5	11	100	4	48
	Kendrapara	1	6	140	4	60
	Khordha	0	4	100	4	52
Andhra	Nellore	8	18	110	4.5	60
Pradesh	East Godavari	4	17	125	4.5	52
	Srikakulam	5	12	100	4	56
	Guntur	0	0	127	7.5	56
	Visakhapatnam	4	8	125	4	52
	Krishna	5	12	127	5.5	56
	West Godavari	3	6	127	5	52
	Prakasam	3	5	115	6	52
	Vizianagaram	1	3	94	4	52
Tamil Nadu	Pudukkottai	1	1	55	7	52
	Kanchipuram	8	13	55	3.5	68
	Cuddalore	4	6	90	3.5	68
	Tiruvarur	3	6	90	5.5	60
	Nagappattinam	3	10	90	4.5	68

Figure 4 Cyclone parameters under eastern coastal cities

The Bay of Bengal witnesses cyclones both pre-monsoon as well as post-monsoon. The average temperature in the Bay of Bengal around the year is high - about 28 degrees. The lack of a landmass in the basin propels the cyclone to move towards the Indian coastline.

1. Vulnerability (acc. To NULM)

Under the National Urban Livelihoods Mission (NULM) in India, Vulnerability refers to a condition or state of being susceptible to risks, shocks, or adverse events that could significantly impact an individual or community's socioeconomic well-being, especially in urban areas.

2. Disaster Resilience (acc. to UNDRR)

The ability of a system, community or society exposed to hazards to resist, absorb, accommodate, adapt to, transform and recover from the effects of a hazard in a timely and efficient manner, including through the preservation and restoration of its essential basic structures and functions through risk management.

3. Mitigation (acc. to Sendai Framework of UNDRR)



The lessening or minimizing of the adverse impacts of a hazardous event.



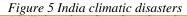




Figure 6 India Wind zone map

3. LITERATURE REVIEW

Research paper-based reviews:

Coastal cities globally exemplify multifaceted priorities across disaster preparedness, cultural heritage protection, environmental sustainability, and socio-economic security for tourism-dependent populations. Reviewing domain literature enables contextualization of the research by illuminating planning initiatives, persisting gaps, and interlinkages between key variables. This grounds the primary investigation within established theoretical discourse while identifying avenues for contributing original perspectives centered on cyclone risks facing Indian coastal cities.

Few of them are listed below:

1. Barrios, A., Williams, D. S., Le Masson, V., & Norton, D. (2022). Managing climate extremes in faith-based tourism destinations: The case of Lourdes. Current

Issues in Tourism, 1-19

Lourdes in France is a major Catholic pilgrimage destination near the Pyrenees mountains. Barrios et al. (2022) examined the city's resilience planning for flash floods, landslides and other mountain hazards exacerbated by climate change. Key initiatives include early warning systems, emergency management strengthening, infrastructure adaptations, ecosystem-based approaches and tourism enterprise preparedness.

2. Tantiwiramanond, K., & Pandey, R. (2021). Progress and challenges of building urban climate change resilience: A case study of Pattaya City, Thailand. Climate Risk Management, 33, 100305.

Pattaya in Thailand attracts beach tourism but faces tropical cyclone and coastal erosion risks. Tantiwiramanond and Pandey (2021) reviewed resilience initiatives like coastal replenishment, mangrove restoration, disaster risk reduction planning and community capacity building.

3. Sadeh, E., Paz, S., & Zolotov, Y. (2022). Urban resilience vs sacred space: The case of tourism resilience in the city of Tiberias. Tourism Geographies, 1-23

Tiberias in Israel, an important spiritual destination, grapples with seismic risks and water scarcity challenges. Sadeh et al. (2022) reviewed resilience initiatives like earthquake-resistant construction, desalination facilities, public preparedness programs and tourism sector readiness. Holistic planning integrating physical and social dimensions with community participation was highlighted

4. Samikannu, R. J. (2020). Disaster preparedness and coastal tourism–A study about Velankanni, a coastal pilgrimage town. International Journal of Religious Tourism and Pilgrimage, 8(vii), 47-56.

Velankanni in Tamil Nadu is an important Christian pilgrimage site along India's cyclone-prone southeastern coast. Samikannu, R. J. (2020) listed key measures including early warning systems, emergency shelters near the Basilica, evacuation planning, cyclone-proofing of infrastructure, and mangrove restoration. The study noted continued risks to marginalized fishing communities' resilience and advocated their inclusion in planning.

5. Ramachandran, A. (2018). Rameswaram–Building a resilient city to overcome coastal vulnerabilities. Urban resilience to climate change-related disasters, International seminar report, 40-49

Rameshwaram, attracting Hindu pilgrims, grapples with cyclones, storm surge and erosion threats. Ramachandran, A. (2018) said resilience initiatives include shoreline protection walls, mangrove restoration, disaster management planning and community capacity building. Gaps exist in early warning access, infrastructure upgrades and socio-economic vulnerabilities.

6. Jigyasu, R., & Upadhyay, R. (2021). Covid-19: Integrating top down and bottom up strategy for building urban disaster resilience in India. Disaster



ISSN: 2582-3930

Prevention and Management, 30(4/5), 588-602. Jigyasu and Upadhyay (2021) examined urban disaster

resilience planning in India and proposed a model integrating top-down and bottom-up strategies focused on vulnerable communities. They conclude that effective resilience building requires integration across urban planning domains alongside strengthening community capacities.

7. Jain, S., Jain, P. K., & Jain, C. (2016). An assessment framework for urban sustainability in Indian cities. International Journal of Sustainable Built Environment, 5(2), 472-491.

Jain et al. (2016) developed a sustainability assessment framework for urban development projects in India consisting of environmental, economic and social parameters. Applying this to planned smart city proposals revealed moderate sustainability scores, indicating scope for improvement. The study emphasized that urban planning in India needs to move beyond growth-centric models and integrate sustainability principles for liveable and inclusive cities.

8. Perera, N., & Weerakoon, D. (2021). Building resilience cities to climate change: lesson learned from Galle, Sri Lanka. Proceedings of the International Forestry and Environment Symposium, 26

The coastal heritage city of Galle in Sri Lanka with its fort attracts significant tourism but faces climate risks like storms, flooding and erosion. Perera and Weerakoon (2021) assessed Galle's resilience planning centered on early warnings, ecosystem restoration, community preparedness, livelihood continuity and cultural heritage protection.

9. Sharma, A., Srivastava, S., Bhasin, S., Khare, D., & Gill, S. S. (2022). Scorecarding City Disaster Resilience: Learnings from Asian Cities. International Journal of Disaster Risk Science, 1-17.

Sharma et al. (2022) reviewed disaster resilience approaches in 6 Asian cities using a disaster resilience scorecard tool. The findings showed a lack of integrative planning for enhancing physical, social, economic and institutional resilience. The study advocated for resilience frameworks tailored to local contexts over one-size-fits all models.

10. Comerio, M. C. (2014). Disaster recovery and community renewal: Housing approaches. Cityscape, 51-68

Tacloban was devastated in 2013 by Typhoon Haiyan which killed over 6,000 residents. Previously allowed residential construction within 40 meters of coast left communities extremely exposed (Comerio, 2014). Post disaster, Tacloban revised its Comprehensive Land Use Plan 2015-2025. It imposed a no-build zone 100 meters inland from shore, elevated base flood levels by 2 feet based on storm surge data and designated specific sites for relocated housing of survivors away from storm surge hotspots.

Inferences

1. Various religious tourism destinations combat climate challenges through diverse strategies, including early

warnings, infrastructure adaptations, and community capacity building, such as earthquake-resistant construction and mangrove restoration.

- Successful resilience involves integrated planning, 2. considering both physical and social dimensions. Strategies merging community participation, early warnings, and infrastructure upgrades prove vital, addressing a spectrum of risks.
- Resilience planning must be inclusive, incorporating 3. marginalized communities like fishing communities. Recognizing their vulnerabilities ensures comprehensive and fair disaster preparedness.
- 4. Despite efforts, resilience planning faces challenges like limited early warnings and socio-economic vulnerabilities. Addressing including gaps, infrastructure upgrades, is crucial for effective disaster management.
- Tailoring resilience frameworks to local contexts is 5. crucial. One-size-fits-all models prove inadequate, emphasizing the need for context-specific approaches, especially in diverse Asian cities.

Case study-based reviews:

Velankanni, Tamil Nadu

Velankanni in Tamil Nadu is an important Christian pilgrimage center and coastal tourism destination along the Bay of Bengal facing cyclone and flood risks. The Basilica of Our Lady of Good Health attracts millions of devotees annually.

Recognizing vulnerability of tourism-dependent communities, Velankanni has invested building. As examined by Asha et al. (2020), key initiatives include:

- Early warning communication systems along the coast
- Cyclone shelters constructed near the Basilica •
- Coastal afforestation using casuarina trees for • bioshielding
- Evacuation planning with routes and procedures
- Training programs for local community members and tourism operators
- Upgrades to storm water drainage infrastructure

Rameshwaram, Tamil Nadu

Rameshwaram in Tamil Nadu is an important Hindu pilgrimage center located on Pamban island and faces risks from cyclones, storm surges and coastal erosion. The Ramanathaswamy temple attracts devotees throughout the year being part of the Char Dham pilgrimage.

Rameshwaram has invested in resilience building though gaps persist. As per Nallathiga (2019), initiatives include:

- Seawalls along vulnerable beach stretches for coastal protection
- Mangrove planting to restore degraded mangroves

SJIF Rating: 8.448

ISSN: 2582-3930

- Cyclone preparation plan and disaster management authority
- Community awareness programs on preparedness

Puri, Odisha

Puri in Odisha, India attracts over 5 million Hindu pilgrims annually to the revered Jagannath Temple located on the cyclone prone Bay of Bengal coast. The temple and city have faced repeated cyclones, storm surges and floods, disrupting religious tourism and linked livelihoods.

After the devastating 1999 Odisha cyclone, Mohapatra (2021) discussed that Puri has invested in resilience building for the temple area and city through measures like shelters, evacuation planning, mangrove restoration and community preparedness.

Vishakapatnam, Andhra Pradesh

Visakhapatnam in Andhra Pradesh, located on the Bay of Bengal coast, faces risks from frequent cyclones, storms and floods. It is also an important port city and industrial hub. Past disasters have caused loss of lives, property damage and economic disruptions.

Visakhapatnam has invested in resilience building. As per Krishna (2021), major resilience initiatives are implemented through early warnings, evacuation planning, shelter construction and seawalls along vulnerable beach stretches. Mangrove restoration has also been undertaken.

Gaps and Challenges:

Velankanni

- Participation of marginalized fishing communities and affordable housing residents in planning and accessing resilience measures remains limited.
- Land use regulation and disaster-resilient infrastructure upgrades are less

Rameshwaram

- Gaps in cyclone shelter infrastructure and capacity to accommodate large numbers of pilgrims and residents during cyclones.
- Lack of disaster-resilient infrastructure and amenities at the temple and tourism sites to ensure continuity of religious tourism.
- Absence of customized resilience building programs and resources for tourism enterprises and small businesses.
- Limited regulation on new construction in high-risk coastal zones, increasing vulnerability.

Puri

- Gaps in evacuation infrastructure around temple area during peak tourist seasons.
- Constraints in harnessing private sector participation for ecosystem-centric initiatives like shelter infrastructure and mangrove restoration.

- Shortfalls in following disaster-resilient building codes for hotels, small businesses and public amenities around the temple area.
- Coordination gaps between disaster management agencies, temple administration and tourism promotion boards.
- Unregulated development in high-risk zones that exacerbate risk exposure.

Vishakapatnam

- Inadequate early warning coverage in marginalized fishing settlements lacking communication infrastructure.
- Limitations in structural protection measures like seawalls and protective coastal ecosystems like sand dunes and mangroves which require complementary natural buffers.
- Lack of climate-proofing and resilience standards for critical economic infrastructure in the port and industrial zones.
- Absence of customized business continuity, livelihood protection and recovery schemes tailored to the large informal sector.

4. RESILIENCE FOCUSED INTERVENTIONS AND THEIR IMPACTS

INTERVENTIONS	IMPLEMENTATION	IMPACT
Early Warning Systems (2000-2020)	Implemented extensively across Odisha, Andhra Pradesh and Tamil Nadu cyclone hotspots through grids of observation infrastructure, communication networks and community outreach.	Enhanced lead times for response, informed evacuation planning, and lowered mortality from severe cyclones.
Coastal Bioshields (2021)	Mangrove restoration and plantation initiatives along vulnerable shorelines like in Odisha and West Bengal.	Reduced inland surge penetratio n, minimized erosion and restricts damages of major storms. Must integrate livelihood security

IMDACT



SJIF Rating: 8.448

ISSN: 2582-3930

		for effectiven ess and sustainabil ity.
Post-Disaster Cash Transfers (1999-2020)	Direct benefit cash transfers to affected households piloted post- disasters in Tamil Nadu, Puducherry and Andhra Pradesh.	Supported early relief and short- term recovery of vulnerable sections like fishers, farmers and informal workers. Administr ative and data barriers must be addressed.
Resilient Housing Programs for Fisherfolk (2019)	Initiating programs to construct resilient housing for fishing communities along the coastline, integrating climate-resilient designs and materials in Chennai.	Enhanced housing stability for fisherfolk, reduced vulnerabili ty to cyclones and storms, and ensured continuity in livelihood s even after severe weather events.
Integrated Coastal Zone Management (ICZM) (2016)	Implementing an ICZM plan tailored to Kochi's coastal region, involving stakeholders for sustainable coastal development, erosion control, and biodiversity conservation.	Improved coastal resilience through balanced developme nt, reduced vulnerabili ty to

erosion,
preservati
on of
marine
ecosystem
s, and
sustainabl
e use of
coastal
resources.
This
approach
aims for
long-term
environme
ntal and
socio-
economic
benefits.

5. ANALYSIS

Study Of Livelihood Reliance On Tourism Activities From Case Studies

Velankanni

- Popular Catholic pilgrimage center receiving over 4 million religious tourists annually to the Basilica of Our Lady of Good Health (The Hindu, 2022).
- Estimated 35-40% residents directly engaged in tourism related jobs like lodging, restaurants, souvenir shops catering to tourists (Srinivasan, 2014)

Rameshwaram

- Major pilgrimage site for Hindus to the Ramanathaswamy Temple, also gateway for trips to nearby Pamban Island beach attracting over 4.5 million tourists yearly (Tourism.gov, 2020).
- Local fishermen double up as tour guides and taxi operators due to the boom in faith tourism supporting nearly 60% households (Shakeela & Becken, 2015).

Puri

- The city receives over 6 million pilgrimage tourists annually to Puri's Jagannath Temple and its beach attracts leisure visitors (Padhiary, 2010).
- Tourism employs over 35% of the workforce directly and indirectly - in hotels, transport and street vendors (Nayak, 2021).

Vishakapatnam

- Major tourist destination with 2.2 million visitors in 2018, renowned for beaches, Buddhist sites and wildlife tourism (India Tourism Statistics, 2020).
- Direct contribution of travel & tourism in city GDP was 13.1% in 2017 providing 11.3% of jobs (WTTC, 2019).



SJIF Rating: 8.448

ISSN: 2582-3930

Identified vulnerable marginalized class in classified Service Providers Daily wage laborers, Η and Labourers rickshaw pullers, and cities: individuals offering services like flower garland making, Directly Engaged With Tourism religious rituals, or **VULNERABLE** MAJOR TRADE AND Impact cleaning services at MARGINALIZED THEIR OCCUPATION Scale these sites CLASS IN TYPE (H/M/L)**CLASSIFIED** CITIES Other Existing Vulnerable Occupations **VULNERABLE** MAJOR **Impact Scale** Tour Guides and People from marginalized Μ MARGINALIZED **TRADE AND** (H/M/L)Hospitality backgrounds often work as CLASS IN THEIR Workers tour guides, drivers, or in CLASSIFIED **OCCUPATION** the hospitality sector CITIES TYPE catering to tourists Н Fisherman Fishermen are Street Vendors and Individuals and Μ community individuals Small-Scale communities run small engaged in the Traders shops or stalls selling capture of fish religious offerings, and other marine souvenirs, food items, and resources for other goods to pilgrims and sustenance or tourists visiting temples. commercial purposes Performers and They entertain pilgrims Η Musicians and tourists by showcasing Aquaculture Aquaculture М their traditional dances, Farmers farmers engage in music. or street the cultivation of performances near aquatic religious sites. organisms, such as fish, prawns, or Temple priests and Ancestral Communities L mollusks, in associated workers involved in temple controlled activities on daily basis environments like and religious tourism does ponds or supplement to highest enclosures. extent. Agricultural Agricultural Μ Labourers labourers in Indirectly Engaged With Tourism coastal areas are **VULNERABLE** MAJOR TRADE AND Impact individuals MARGINALIZED Scale THEIR involved in CLASS IN **OCCUPATION TYPE** farming activities, (H/M/L)**CLASSIFIED** including CITIES cultivation and harvesting of Local Artisans and Communities engaged in Μ crops in Handicraft Workers pottery, sculpture, proximity to the weaving, painting, and coastline. other crafts often sell their products to tourists Coastal Transport Cyclones can Η visiting religious sites. disrupt coastal transportation, damage vessels,



SJIF Rating: 8.448

ISSN: 2582-3930

		1
	and impact the	
	livelihoods of	
	those dependent	
	on coastal	
	transport	
Boat builders and	Individuals	Μ
repairers	involved in the	
	construction and	
	repair of boats,	
	which are crucial	
	for the fishing	
	industry.	
Salt pan workers	Salt pan workers	Н
	are involved in	
	the extraction of	
	salt from saline	
	water in coastal	
	areas	

6. Identified components in socio-economic vulnerabilities

Physical Interventions <-> Possible Social Implications

Physical Interventions	Possible Social Implications
Construction of cyclone shelter	 Acquisition of small amount of private lands Use of public lands Impacts to non title holders on public lands Damages to standing crops and plantations Loss of livelihoods
Construction of link roads/bridges and culverts	 Resettlement of families Loss of existing structures and community property Loss of livelihoods
Construction of saline embankments	 Temporary influx of labour Loss of mangrove ecosystem/communit y forest on which nearby residents/local population are dependent for fuel wood/grazing etc Private Land acquisiton
Regeneration of mangroves & Shelterbelt plantations	Loss of livelihoodSmall amount of

	land requirement for plantations
Towers for communication	Acquisition of landLoss of livelihoods

Physical Interventions <-> Possible Entitlement Implications

Private Property:

- Loss of Property: Individuals may experience the loss of personal or residential property due to cyclone-resilient construction activities in coastal areas.
- Compensation at Market Value: As per the Land Acquisition, Rehabilitation, and Resettlement Act (LARR), 2013, affected property owners are entitled to compensation at the prevailing market value.

Agricultural Property:

- Agricultural Land and Standing Crops/Trees: Cyclone resilience measures may impact agricultural lands and standing crops, necessitating compensation for losses incurred.
- Compensation at Replacement Cost or Actual Market Value: Compensation is provided based on the "replacement cost" or the actual market value of the affected agricultural property.

Livelihood:

- Wage Earning (Occupation): Individuals reliant on specific occupations may face disruptions to their livelihoods due to cyclone-resilient constructions.
- Income Restoration: Compensation and support mechanisms are implemented to restore lost income and ensure financial stability for those whose livelihoods are affected.
- Financial Assistance: Direct financial assistance may be provided to individuals to mitigate the economic impact on their livelihoods.

Non-Title Holders:

- Encroachers (Squatters): Individuals residing in areas without legal title may be considered as encroachers or squatters.
- Assistance/Rehabilitation: Cyclone-resilient constructions may involve assistance and rehabilitation programs for non-title holders to address housing and settlement issues.

Special Category:

- SC/ST/Tribal Communities: Special provisions are made for Scheduled Castes (SC), Scheduled Tribes (ST), and tribal communities.
- Assistance: These communities may receive specific assistance tailored to their unique needs to ensure

SJIF Rating: 8.448

ISSN: 2582-3930

equitable access to benefits and opportunities arising from cyclone-resilient measures.

Inferences

The identified socio-economic vulnerabilities linked to cyclone resilience interventions underscore the intricate balance needed between developmental efforts and their potential adverse impacts. Land acquisition, a common thread across projects, has far-reaching consequences on livelihoods and ecosystems. Resettlement efforts, though essential, may disrupt existing community structures. The nuanced interplay of physical interventions and social implications highlights the need for meticulous planning, community engagement, and sustainable strategies to mitigate the unintended consequences of cyclone resilience projects.

7. Laws, Rules, Regulations and policies review POLICIES AND PLANS

National Cyclone Risk Mitigation Project (NCRMP): Year: Started in 2011

Regulatory Body: Ministry of Home Affairs

Funding Body: World Bank and Government of India

Managing Body: National Disaster Management Authority

Objective: Focuses on enhancing preparedness, early warning systems, infrastructure improvement, and capacity building for cyclone-prone areas.

National Disaster Management Plan (NDMP): Year: Introduced in 2016

Regulatory Body: Ministry of Home Affairs Funding Body: Government of India

Managing Body: National Disaster Management Authority (NDMA)

Objective: Provides a framework for disaster management, including cyclones, with a focus on preparedness, response, recovery, and mitigation measures.

Cyclone Warning Dissemination System (CWDS): Year: Ongoing

Regulatory Body: India Meteorological Department

Funding Body: Ministry of Earth Sciences

Managing Body: India Meteorological Department

Objective: Aims to disseminate timely and accurate cyclone warnings to vulnerable communities through various communication channels.

National Cyclone Risk Mitigation Project-II (NCRMP-II): Year: Commenced in 2015

Regulatory Body: Ministry of Home Affairs

Funding Body: World Bank and Government of India

Managing Body: National Disaster Management Authority

Objective: Focuses on enhancing cyclone risk mitigation infrastructure, capacity building, and strengthening early warning systems in high-risk areas.

Integrated Coastal Zone Management (ICZM) Programme: Year: Launched in 1997 (later revised in 2015)

Regulatory Body: MoEFCC

Funding Body: Government of India and World Bank (in some phases)

Managing Body: MoEFCC, SCZMAs

Objective: Aims to manage coastal zones sustainably, considering various aspects including cyclone vulnerability, habitat conservation, and livelihood improvement.

The array of policies and plans for cyclone mitigation in India reflects a comprehensive and collaborative approach involving various government bodies, international organizations, and meteorological departments. The presence of initiatives like the National Cyclone Risk Mitigation Project (NCRMP) and the Cyclone Warning Dissemination System (CWDS) emphasizes the priority placed on preparedness, infrastructure improvement, and timely warnings.

These efforts, collectively outlined in policies such as the National Disaster Management Plan (NDMP) and Integrated Coastal Zone Management (ICZM) Programme, underscore the nation's commitment to a holistic and multi-dimensional strategy for cyclone resilience.

Laws, rules, regulations and policies:

National-level policies with only physical interventions

NOTIFICA- TIONS	ABOUT	REGUL- ATIONS	PHYSICAL IMPLICATIONS
Environmen	Introduce	Category	Cyclone shelters
t	d as an	'A'	being proposed
(Protection)	umbrella	projects	under the project
Act, 1986 &	Act, 1986 & legislation		are less than 20,000
EIA	EIA that		sqm in size
Notification	Notification provides a		a
	holistic	impacts	Saline

I



SJIF Rating: 8.448

ISSN: 2582-3930

Coastal Regulation Zone Notification (CRZ), 1986	framewor k for the protection and improvem ent to the environm ent Restrictio ns have been imposed on industries, operations and processes within the CRZ	on human health, and natural and manmade resources . Those projects require clearance from MoEF. Category 'B' projects require prior environm ental clearance SEIAA Based on: For regulatin g developm ent activities, the coastal stretches within 500 metres of HTL on the landward side are classified into four categorie s (CRZ 1- 4)	embankments - the area (base x width) is ≥20,000 sq. m in size requires. Road/Culverts/Brid ges, Plantation Shelter, Mangroves, Coastal Canal and Transmission Tower: Not applicable CRZ Norms State/Union Territory level CRZ regulation and in the state / UT coastal zone management plan	Water and Air (Prevention & Control of Pollution) ActsActs	CPCB and SPCB : Responsib ilities include managing , standardiz ing , monitorin g, licensing. Regulatio n and Controllin g for protection of monumen ts and archealogi cal sites in India.	nt Managin g water quality and effluent standards , as well as monitorin g water quality, prosecuti ng offenders and issuing licenses for constructi on and operation of certain facilities. No developm ent activity is permitted in the "protecte d area"(100 m) and developm ent activities likely to damage the protected property are not permitted	All construction contractors need to obtain the consent- to-establish and consent-to-operate for the various plants - concrete batching, stone crushing and other plants that they may erect for the purpose of construction from SPCB. If activities are to be done in the controlled area of protected properties, then the respective line department should take the necessary permissions from the ASI.
Forest (Conservati on) Act, 1980	Cases of diversion of forest area and felling of roadside plantation	Dependin g on the size of the tract to be cleared, clearance s are applied for at the following levels of governme	>20 Ha (or, 10 Ha in hilly area) – Central Govt 5 to 20 Ha – CCF Regional Office < 5 HA – State Govt Area has forest density of more than 40%, permission to undertake any work			permitted in the "controlle d area"(300 m) without prior permissio n of the Archaeol ogical Survey of	



SJIF Rating: 8.448

ISSN: 2582-3930

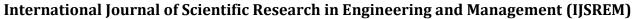
	India (ASI)	

National level policies with both physical interventions and social interventions

NOTI FICA TION S	ABO UT	REG ULA TION S	PHYSI CAL IMPLI CATI ONS	SOCIAL IMPLICATIONS	2. WC Envir onme ntal
Natio nal Rehab ilitatio n and Resett lemen t Policy , 2007	Polic y strike s a balan ce betw een the need for land for devel opme ntal activi ties & prote cting the intere sts of land owne rs and other s	Rehab ilitati on and Settle ment Polici es	All PAPs for the sub- project s should be compe nsated accordi ngly. State specifi c Rehabi litation & Resettl ement Policie s also apply based on the Entitle ment Matrix adopte d for the project	The benefits under the new policy are available to all Project Affected Persons (PAP) & families whose land, property or livelihood is adversely affected by land acquisition, involuntary displacement due to natural calamities, etc.	Assess ment (OP 4.01) Involu ntary Resett lemen t (OP 4.12)
The Rams ar Conve	Inter natio nal treaty	Stem the progre ssive	Accord ing to the Ramsar	Recognizing the fundamental ecological functions of wetlands and their economic,	

ntion,	for	encro	list,	cultural, scientific, and
1971	the	achme	there	recreational value
	conse	nt on	are 9	
	rvati	and	designa	
	on	loss	ted	
	and	of	coastal	
	sustai	wetla	wetlan	
	nable	nds	ds in	
	utiliz		the	
	ation		country	
	of		which	
	wetla		are	
	nds		require	
			d to be	
			protect	
			ed.	
2. WOR	LD BAI	NK POL	ICIES (Ba	ank lending operations)
Envir	Preve	Identi	Operati	Improve decision
onme	nt	fy,	onal	making, to ensure that
ntal	and	avoid,	Policy	project options under
Assess	mitig	and	(OP)/B	consideration are sound
ment	ate	mitiga	ank	and sustainable and that
(OP	undu	te the	Proced	potentially affected
4.01)	e	potent	ure	people have been
	harm	ial	(BP)	properly consulted
	to	negati	4.01:	
	peopl	ve	Enviro	
	6 and	anviro	nmenta	

ss	nt and mitig ate undu e harm to peopl e and their envir onme nt in the	fy, avoid, and mitiga te the potent ial negati ve enviro nment al impac t.	onal Policy (OP)/B ank Proced ure (BP) 4.01: Enviro nmenta 1 Assess ment	making, to ensure that project options under consideration are sound and sustainable and that potentially affected people have been properly consulted
u 7 tt n	devel opme nt proce ss. Thes e polici es provi de guide lines for bank and borro wer staffs in the identi ficati	Avoid involu ntary resettl ement to the extent feasib le / mini mize and mitiga te advers e social and econo mic impac ts	•	Participation of displaced people in resettlement planning and implementation Assist displaced persons in their efforts to improve or at least restore their incomes and standards of living after displacement Compensation and other resettlement measures to achieve its objectives



SJIF Rating: 8.448

ISSN: 2582-3930



Indige	on,	To identify indigenous peoples, consult
nous	prepa	with them, and ensure that they participate
People	ratio	in, and benefit from Bank-funded
s (OP	n,	operations in a culturally appropriate way
4.10)	and	
	imple	
	ment	
	ation	
	of	
	progr	
	ams	
	and	
	proje	
	cts	

Discussion on the existing policies

The array of national policies and plans underscores India's strategic focus on enhancing cyclone preparedness and response capacities. Initiatives like the National Cyclone Risk Mitigation Project, early warning dissemination mechanisms, and coastal zone management programs reflect policy priorities around risk-informed infrastructure upgrades, timely forecasting, and community-centric capacity building. These efforts align with global frameworks like Sendai and integrate learnings from past disasters to systematically bolster resilience. However, policy gaps exist regarding implementation, especially in catalyzing action across scales through coherent governance and inclusive community participation.

Similarly, while environmental and social safeguard regulations mandate robust impact assessments, their fragmented governance hinders streamlined enforcement, necessitating coordination under holistic frameworks like the National Disaster Management Plan.

However, resilience policies exhibit limited integration with key issues like sustainability, climate adaptation or addressing socio-economic disparities exacerbating cyclone vulnerability. Laws and standards around resilient land use, housing and infrastructure also require further strengthening to effectively disaster-proof exposed urban coastal settlements through regulation in addition to commendable risk mitigation investments underway.

8. Recommendations

- 1) Mainstream resilience across urban coastal planning through coordinated efforts between city agencies, communities and the private sector around risk-informed land use, housing policies and infrastructure upgrades.
- Implement differential land use zoning defining no development zones or density restrictions for high risk areas based on surge models, mangrove buffers and affordable housing sites.
- 3) Expand funding and technical support for resilient affordable housing schemes, integrating disaster-resilient

materials, customized designs and relocation stipends through housing agencies and private developers.

- Develop localized resilience indexes tracking socioeconomic vulnerabilities through granular analytics on housing quality, healthcare access, secure jobs and enterprise stability to enable targeted planning.
- 5) India's coastal cities must transition towards resilience planning frameworks that align cyclone preparedness with sustainability and social inclusion to secure equitable outcomes. Mainstreaming resilience requires coordinated efforts between urban planning agencies, infrastructure bodies, communities and private sector around risk-informed development.
- 6) Cities can implement differential land use policies defining no development zones in high risk areas near shorelines based on storm surge models, while imposing density limits aligned with protective ecosystems like mangroves. Expanding resilient affordable housing schemes through public-private partnerships is vital, disaster-resilient building integrating materials, customized community-centric design, relocation stipends and land titling support. Granular vulnerability analytics assessing housing quality, health access, secure jobs and small business stability can inform localized planning.
- 7) The National Cyclone Risk Mitigation Project, National Disaster Management Plan and State Coastal Zone Management Plans provide entry points for operationalizing these recommendations through existing programs for early warning systems, capacity building, and infrastructure development. Climate-centric funding mechanisms also offer scope for investments in resilience, sustainability and inclusion.
- 8) By coupling risk mitigation programs with policies tackling inequality, cities can address exposure, socioeconomic risks and sectoral dependencies holistically, enhancing capacities of vulnerable communities to prepare, adapt and transform in the face of climate threats.

9. Conclusion

Coastal cities in India, especially along the Bay of Bengal, face amplified threats from intensifying cyclones and storm surges. This necessitates urgent enhancements in resilience planning to secure the safety and wellbeing of millions of residents dependent on religious tourism economies.

Early warning systems, emergency shelters, evacuation protocols have expanded over past decades, enhancing preparedness. However, significant gaps persist regarding implementation of resilience standards for infrastructure, housing, customized enterprise support tools catering to marginalized groups. Coastal resilience planning must shift from isolated efforts to integrated frameworks recognizing the interactions between physical climate risks, socio-economic disparities and sectoral dependencies like tourism. Outcomes should balance hazard mitigation alongside sustainability imperatives and social inclusion.

The path forward demands a paradigm shift to participatory, bottom-up planning processes that engage vulnerable fishing settlements, religious tourism workers and urban poor

SJIF Rating: 8.448

ISSN: 2582-3930

alongside top-down resilience policies and investments. India's coastal cities must implement resilience benchmarks for construction, land use regulations and public infrastructure, hand in hand with social protection schemes like resilient affordable housing, secure jobs and enterprise continuity tools.

By coupling hard resilience measures like early warnings and shelters with soft resilience mechanisms designed through participation of marginalized communities, coastal cities can enhance capacities to absorb climate shocks. They can also enable inclusive rebuilding of inequitable tourism-based economies, addressing exposure, socio-economic risks and sectoral dependencies in a holistic manner.

The key would be to adopt integrated frameworks recognizing the need to balance resilience for lives and livelihoods in the face of cyclones alongside imperatives of sustainability and social equity. Coastal cities must also leverage emerging innovations around nature-based resilience, risk transfer tools like insurance, Climate-Smart technologies and shared accountability across city agencies, private sector and communities themselves.Only through multi-dimensional perspectives bridging top-down and bottom-up action across scales, can India's coastal cities secure inclusive outcomes, enhancing capacities of vulnerable communities to prepare, adapt and transform in the face of climate risks.

REFERENCES

[1] Bhatt, Y., Krishnaswamy, J., Sreekumar, N., & Carius, A. (2022). Tackling inequality to build urban climate resilience: learnings from Chennai and Surat. Climate Policy, 1-17.

[2] Hallegatte, S., Rentschler, J., & Walsh, B. (2020). Building inclusive and resilient futures. One Earth, 2(5), 464-474.

[3] Jain, S., Jain, P. K., & Jain, C. (2016). An assessment framework for urban sustainability in Indian cities. International Journal of Sustainable Built Environment, 5(2), 472-491.

[4] Jigyasu, R., & Upadhyay, R. (2021). Covid-19: Integrating top down and bottom up strategy for building urban disaster resilience in India. Disaster Prevention and Management, 30(4/5), 588-602.

[5] Masruroh, N. A., Kovács, E., Grêt-Regamey, A., & Bebi, P. (2022). Developing an integrated sustainability assessment framework for coastal urban planning. Ocean & Coastal Management, 230, 105927.

[6] Saja, A., Teo, M., Goonetilleke, A., & Ziyath, A. M. (2019). An inclusive and adaptive framework for enhancing disaster resilience in coastal urban settlements. International journal of disaster risk reduction, 101431.

[7] Sharma, A., Srivastava, S., Bhasin, S., Khare, D., & Gill, S. S. (2022). Scorecarding City Disaster Resilience: Learnings from Asian Cities. International Journal of Disaster Risk Science, 1-17.

[8] Asariotis, R., & Benamara, H. (Eds.). (2012). Maritime transport and the climate change challenge. Routledge.

[9] Perera, N., & Weerakoon, D. (2021). Building resilience cities to climate change: lesson learned from Galle, Sri Lanka. Proceedings of the International Forestry and Environment Symposium, 26

[10] UNDRR (2015). Sendai Framework for Disaster Risk Reduction 2015-2030. Geneva: UNDRR.

[11] UN-Habitat (2020). World Cities Report 2020: The Value of Sustainable Urbanization. Nairobi: United Nations Human Settlements Programme.

[12] MoEFCC (2019). Coastal Regulation Zone Notifications 2019. New Delhi: Ministry of Environment, Forest and Climate Change.

[13] Revi, A. et al. (2022). India: Extreme Weather Events, Casualties and Adaptation. Grantham Institute Briefing Paper No 36. London: Imperial College London.

[14] Khan, F.I. and Rahman, M.A.A., 2007. Partnership approach to disaster management in Bangladesh: a critical policy assessment

[15] McNamara, K.E. and Prasad, S.S., 2013. Coping with extreme weather: Communities in Fiji and Vanuatu share their experiences and knowledge

[16] Kunte, P. (2014). Coastal Vulnerability and adaptation assessment using geospatial techniques for Mumbai coastal city, Maharashtra. Coastal and Resilience Planning for the City of Mumbai, M. Arch Thesis, 1-85. Retrieved from https://repository.tudelft.nl/islandora/object/uuid:95cd6bd0-d4ae-4498-972d-db4ac57e6b1c?collection=education

[17] City of New Orleans. (2012). Comprehensive zoning ordinance. Retrieved from https://czo.nola.gov/

[18] Queensland Government. (2014). Building Codes Queensland: Amendment 1. Retrieved from http://ebook.slq.qld.gov.au/info/public/Building/BCAQ_Vol1_Amen d1.pdf

[19] Gabinete, J. (2015). Planning Philippine cities for climate change: The case of Iloilo City and San Fernando City, La Union. Urban Climate, 14, 130-139.

[20] Comerio, M. C. (2014). Disaster recovery and community renewal: Housing approaches. Cityscape, 51-68.

[21] Mohanty, P.K. (2009). Temples, Tourism and Conflicts: A Study of Puri, Odisha. Afro Asian Journal of Anthropology and Social Policy, 1(1), 24-40.

[22] The Economic Times. (2022, August 24). Tourism in Velankanni gets a boost at the start of the annual feast. The Economic Times.

https://economictimes.indiatimes.com/news/india/tourism-in-

velankanni-gets-a-boost-at-the-start-of-the-annual-

feast/articleshow/93800208.cms

[23] Mohanty, J. (2019). Aftermath of cyclone Fani: Claim tourism industry incurred loss of ₹500 crore. Hindustan Times. https://www.hindustantimes.com/bhopal/aftermath-of-cyclone-fani-claim-tourism-industry-incurred-loss-of-500-crore/story-

sDG3kat8bwjnHYKcaNnPrJ.html

[24] Shakeela, A., & Becken, S. (2015). Understanding tourism leaders' perceptions of risks from climate change: An assessment of policy-making processes in the Maldives using the social amplification of risk framework (SARF). Journal of Sustainable Tourism, 23(1), 65-84. Srinivasan, M. (2014, November 27). The growing importance of Velankanni as a domestic pilgrimage site in India. GeoCurrents. https://www.geocurrents.info/cultural-geography/religion/hinduism/the-growing-importance-of-velankanni-as-a-domestic-pilgrimage-site-in-india

[25] Swain, S. K., Mishra, J. M., & Kar, S. K. (2020). The impact of climate change on tourism: The evidence from coastal state of Odisha, India. Journal of Ecotourism, 1-20.

[26] UNDP. (2021). Assessing the impact of cyclone Gaja on livelihoods in coastal Tamil Nadu. https://www.undp.org/philippines/blog/assessing-impact-cyclonegaja-livelihoods-coastal-tamil-nadu

[27] 2019. Queensland Reconstruction Authority. https://www.qra.qld.gov.au/sites/default/files/2019

02/Operation % 20Queensland % 20Recovery % 20Plan % 202019.PDF? v=1548760196

[28] Pichler, A., & Striessnig, E. (2013). Differential vulnerability to hurricanes in Cuba, Haiti, and the Dominican Republic: the contribution of education. Ecology and Society, 18(3).
[29] Kirk, E. J. (2017). Alternatives-to-austerity: reforming national hurricane preparation through intersectional self-reliance organizing in the US, Cuba and beyond. Journal of World-Systems

Research, 23(2), 536-563.



BIOGRAPHIES



Pravash Ranjan Rout is an architect and pursuing urban planning with a Bachelor's in Architecture from VSSUT and currently pursuing Master's in Urban and Regional Planning from AKTU. He has professional experience working on government infrastructure projects, master planning, and architectural design. Rout is a member of the Council Architecture, of Government of India and has expertise in geospatial technologies, climate resilience planning and urban policy formulation.



Ar. Mahima Thussu is currently working as an Assistant professor in Faculty of Architecture and Planning, Dr. APJ Abdul Kalam Technical University, UP. Worked under variety of projects from research on housing sector to preparation of area development plan, master plan and development control regulations revisions, policy making as well as assessment in rural and urban context.

Т