

# **Road Damage Assessment**

## Swati Uparkar<sup>1</sup> Mohit Mande<sup>2</sup>, Balsharan Singh Kandola<sup>3</sup>, Onkar Salunke<sup>4</sup>, Yash Mehta<sup>5</sup>

## Varun Gazala<sup>6</sup>

<sup>1</sup>Artificial Intelligence and Data Science Department, Shah & Anchor Kutchhi Engineering College <sup>2</sup>Artificial Intelligence and Data Science Department, Shah & Anchor Kutchhi Engineering College <sup>3</sup>Artificial Intelligence and Data Science Department, Shah & Anchor Kutchhi Engineering College <sup>4</sup>Artificial Intelligence and Data Science Department, Shah & Anchor Kutchhi Engineering College <sup>5</sup>Artificial Intelligence and Data Science Department, Shah & Anchor Kutchhi Engineering College <sup>6</sup>Artificial Intelligence and Data Science Department, Shah & Anchor Kutchhi Engineering College <sup>6</sup>Artificial Intelligence and Data Science Department, Shah & Anchor Kutchhi Engineering College

Abstract - In this research, the emphasis is placed on the vital function of roadway systems in spurring economic growth, connecting different communities, and ensuring access to crucial services like education and healthcare. The study identifies several key factors contributing to the wear and tear of road infrastructures, such as extreme weather conditions, high traffic volumes, suboptimal construction techniques, and lack of regular upkeep. Specifically, the occurrence of potholes is highlighted as a major concern, leading to not only discomfort for commuters but also potential vehicle damage and increased risk of traffic incidents. To address this, the research proposes a novel approach that involves monitoring the flow and categorizing vehicles by their weight to gauge their impact on road surfaces. For the accurate identification and mapping of potholes, the study utilizes the advanced capabilities of the YoloV8 algorithm. This technique is further enhanced by integrating it with a mobile application and Google Maps, enabling a comprehensive and city-wide application of the pothole detection system. Roads are a critical component of a nation's infrastructure, but they are subject to deterioration over the time due to various factors. Road damage assessment software has emerged as an innovative solution to monitor, evaluate, and prioritize road maintenance needs. This report provides a comprehensive overview of road damage assessment software, starting with an introduction, followed by a literature survey, limitations of the existing systems, problem statement, proposed system, framework, design details, methodology, experimental setup, details of the database, performance evaluation, software and hardware setup, future work, and references.

## Key Words:

Road , Potholes , Damage , deep learning, Accidents, YOLOv8

## **1.INTRODUCTION**

Road conditions have a significant role in determining the effectiveness and safety of transportation, especially in rural regions where socioeconomic growth depends on having access to dependable infrastructure. Nonetheless, the upkeep of rural roads has distinct difficulties due to little resources, a large geographic area, and low population concentrations. Therefore, in many rural areas, including those in India, prompt diagnosis and repair of road damage, such as potholes, remain major issues.

The scope and complexity of road infrastructure management in rural regions could be better for traditional road inspection and maintenance techniques, which frequently rely on human surveys and recurring evaluations. In addition, the lack of qualified workers and resources exacerbates the repair backlog, which worsens road conditions and raises safety concerns for rural areas. In response to these difficulties, the potential of cutting-edge technologies—particularly computer vision and machine learning—to completely transform road maintenance procedures is becoming increasingly apparent. In resource-constrained situations, in particular, these technologies provide a viable way to improve road damage evaluation and detection.

Here, we provide a new method to assess road damage using deep learning techniques—more precisely, we created a YOLOv8 model that is mainly designed to identify potholes in real-time.

Our goal is to significantly increase the effectiveness of road repair activities in India's rural areas by leveraging the potential of a deep learning-based pothole identification algorithm. Proactive actions to repair road damage quickly are made possible by the timely detection of potholes, which minimizes delays to transportation networks and lowers the risk of accidents and injuries to road users, thereby enhancing overall road safety and infrastructure sustainability for rural communities.

Furthermore, more considerable socioeconomic growth in rural regions may be sparked by incorporating modern technologies into road maintenance procedures. By



facilitating access to markets and job opportunities, improved road infrastructure promotes economic growth, improves connectivity, and eases the movement of people and products.

## 2. LITERATURE SURVEY

Our study into the creation of a YOLOv8 model for live pothole identification is based on prior work in the fields of computer vision-based pothole detection and road damage assessment. The subsequent research works have provided significant perspectives and techniques that shaped our strategy.

Paper[1]This research paper focuses on the application of deep learning techniques The research highlights the effectiveness of deeplearning methods in traffic predictiontasks and provides insights into the current state of the field for traffic prediction.

Paper[2]This research paper focuses on utilizing deep learning techniques for traffic flow prediction using big data.The research demonstrates the effectiveness of deep learning models in predicting traffic flow using big data.

Paper[3]This research paper provides a comprehensive review of road extraction

methods specifically designed for high-resolution remote sensing images. It focuses on analyzing technique for accuracy and efficiency.

Paper[4]This study explores the use of machine learning for real-time road damage

detection. It discusses the application of various machine learning algorithms, including deep learning techniques, for identifying and categorizing different types of road damage.

Paper[5]This paper presents a real-time road damage detection method based on computer vision. It utilizes machine learning algorithms to identify different types of road damage.

Paper[6]This study proposes a deep learning approach to detect and classify road

damage. It has achieved promising results in detecting various road damage types, including potholes and cracks.

Paper[7]This paper explores the utilization of acoustic sensing and machine learning for real-time road damage assessment. It discusses the use of

acoustic signatures to identify road damage and assess its severity.

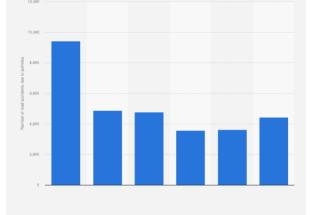
Paper[8]This research focuses on vision-based detection of potholes in real-time. It employs computer vision techniques to detect potholes and monitor road conditions continuously. The study discusses the utilization of camera-based systems installed in vehicles to capture images of the road surface.

## **3. PROPOSED WORK**

Our suggested approach combines data collecting, model training, and real-time deployment to present a novel framework for live pothole identification on roadways. Our technology seeks to improve road infrastructure management by utilizing cutting-edge computer vision and machine learning techniques to detect potholes accurately and in a timely manner. This will enable proactive maintenance operations to guarantee safer and more efficient traffic networks.

Data Collection and Preprocessing:

Images were obtained from two main sources to create a complete dataset for our YOLOv8 model: Kaggle datasets and mobile device local area captures. Using Kaggle yielded a wide variety of road photos, and local photos guaranteed a depiction of the particular road conditions relevant to our research. The dataset underwent augmentation and annotation using the Roboflow platform after data collection. Enhancing dataset variety and quality is a goal of this approach, since it is essential to strong model training.



Model Training and Optimization:

A local training environment was set up to simplify training using the YOLOv8 model. Annotated and augmented photos were easily incorporated into our training workflow by utilising the Roboflow API. To implement YOLOv8, the Ultralytics library was used, which allowed for iterative training over different epochs. Training configurations with epoch counts ranging from 50 to 200 were experimentarily optimised. The goal of fine-tuning was to increase the accuracy of pothole detection while maintaining the model's applicability in practical situations.

T



#### Evaluation and Testing:

Post-training, comprehensive evaluation, and testing were conducted to assess model performance. A dedicated test dataset, comprising diverse images and videos, was employed for quantitative analysis. We computed vital performance factors such as accuracy, precision, and recall. These were computed to gauge the model's efficacy in pothole detection across different environments. Satisfactory performance outcomes validated the model's suitability for real-world deployment.

## Live Detection Implementation:

To enable real-time pothole detection, we leveraged the PysimpleGUI package for scripting live detection functionality. Additionally, a user-friendly graphical interface was developed using PysimpleGUI, facilitating seamless interaction with the live detection system. This integration of YOLOv8 model and live detection script culminated in a cohesive system capable of real-time pothole detection on roads.

## Deployment and Performance Analysis:

In order to enable stakeholders, including road maintenance authorities, to proactively detect and fix potholes, the suggested method was put into practice. The system's effectiveness in terms of real-time processing speed and detection accuracy was demonstrated by performance analysis. Even with encouraging outcomes, the study points out significant drawbacks and suggests areas for further investigation, such as scalability, resilience to changing environmental conditions, and integration with current road maintenance procedures.





## 4. METHODOLOGY

## Data Collection:

The methodology began with the collection of road surface images from Kaggle datasets and local area captures using mobile devices. The dataset was carefully curated to include diverse road conditions and types of road damage, particularly focusing on potholes. We ensured the representativeness and relevance of the dataset to our research objectives.

## Data Preprocessing:

Preprocessing procedures were used to standardize the format and quality of the collected photos. Using the Roboflow platform this involved augmentation, normalization, and scaling. Rotation, flipping, and color tweaks are examples of augmentation techniques that were used to increase dataset diversity and boost model generalization.

## Model Training:

YOLOv8 model training took place in a local training environment. We constructed the YOLOv8 architecture using the Ultralytics package and used the annotated and augmented dataset to train the model. Iterative experimentation was used to adjust hyperparameters in order to maximise pothole detecting accuracy.

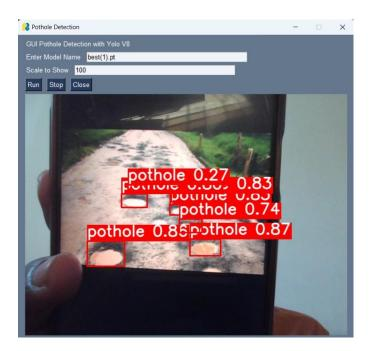
## Model Evaluation:

Conducted rigorous evaluation to assess model performance, including the use of a confusion matrix. Utilized a separate test dataset to evaluate the model's performance.Computed performance metrics such as accuracy, precision, recall, and F1 score from the confusion matrix.



Live Detection System Implementation:

Real-time pothole detection functionality was implemented using the PysimpleGUI package for scripting. Additionally, a graphical user interface (GUI) was developed to facilitate user interaction with the live detection system. The integration of the YOLOv8 model and live detection script enabled real-time pothole detection on roads.



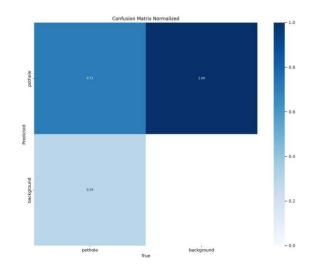
#### Deployment and Performance Analysis:

The finalized live detection system was deployed for practical use, and its performance was evaluated under various real-world scenarios. Performance analysis focused on detection accuracy, real-time processing speed, and user interface usability.

## 5. PERFORMANCE EVALUATION

Important information on the functionality of our suggested live pothole detection system was obtained from our investigation. The confusion matrix analysis provides insight into the system's prediction skills, which is at the heart of our findings.

An essential tool for evaluating the effectiveness of classification models is the confusion matrix, which showed interesting trends in our model's predictions. The system exhibited a noteworthy sensitivity in detecting potholes, as seen by its prediction rate 0.71 for properly recognizing pothole incidents. On the other hand, the prediction rate of background elements was 0.29, which suggests a comparatively lower frequency of false alarms or misclassifications



This detailed knowledge of the prediction behavior of the model offers critical new perspectives on how effective it is in real-world applications. Our method shows potential as a dependable tool for preventive road repair and infrastructure management by emphasizing pothole detection accuracy while minimizing false alarms.

Our investigation further clarified the trade-offs between precision, recall, and confidence thresholds in our model's predictions by examining the precisionconfidence curve, precision-recall curve, and F1confidence curve in addition to the confusion matrix analysis. These visuals provide a comprehensive view of the system's performance at different confidence levels, which helps decision-makers make well-informed choices in actual deployment circumstances.

The F1-confidence curve analysis, which we used to examine the effectiveness of the live pothole detection system, provided additional insights that supported the conclusions drawn from the confusion matrix and other evaluation metrics.

An essential visual aid that demonstrated the relationship between F1 score and confidence thresholds was the F1confidence curve, which gave us a thorough understanding of how well our model performed at various confidence levels. The curve showed an intriguing constant F1 score of 0.74 at a confidence level of 0.514 for all classes.

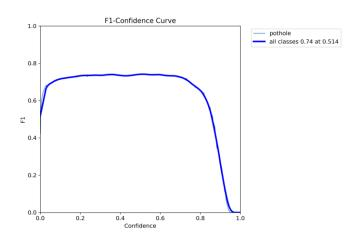
The consistency of F1 scores indicates the resilience and dependability of our model's forecasts in a range of road surface circumstances and forms of road impairment. The system's capacity to maintain a harmonious trade-off between precision and recall—essential for accurate pothole identification while minimizing false positives and false negatives—is demonstrated by a balanced F1 score across all classes.

International Journal of Scientific Research in Engineering and Management (IJSREM)

Volume: 08 Issue: 04 | April - 2024

SJIF Rating: 8.448

ISSN: 2582-3930



Additionally, the model's robustness to variations in prediction confidence is indicated by the stability of F1 scores at different confidence thresholds, which increases confidence in the model's usefulness in real-world scenarios. This performance constancy highlights the system's potential as a dependable tool for preventive road repair and infrastructure management, as well as instilling trust in its capabilities.

The effectiveness and dependability of our live pothole detection system are confirmed by the F1-confidence curve analysis when combined with the insights obtained from the confusion matrix and additional evaluation metrics. Our model is ready to transform road safety and maintenance procedures and bring in a new era of effectiveness and efficiency in urban infrastructure management since it can maintain high F1 scores across all classes at a variety of confidence thresholds.

Our research's overall findings highlight the potential for our live pothole detection system to make a substantial contribution to efforts to manage the road infrastructure. With its real-time detection capabilities and sophisticated machine-learning techniques, our technology has the potential to improve traffic safety and efficiency in metropolitan areas.

## 6. CONCLUSION

1. Importance

Road maintenance plays a vital role in ensuring safe and efficient transportation.

2. Safety

By incorporating pothole detection and vehicle weight detection, our road management system ensures early identification and timely repair of road defects, reducing the risk of accidents and injuries for motorists.

3. Cost and time efficiency

By automating the process of pothole detection and vehicle weight monitoring, our road management

system can reduce manual labor, streamlines maintenance efforts resulting in cost and time savings for both

road users and authorities.

Future work will focus on:

- Enhancing the accuracy and speed of the system.
- Adding alert system for damages .
- Images Dataset Expansion
- Annotation Refinement and Analysis
- User Interface Development
- Addressing privacy concerns and data security.

• Expanding the system's applicability to different road types and conditions.

## ACKNOWLEDGEMENT

This research paper on road damage assessment stands as a testament to the collective efforts and sacrifices of numerous individuals, to whom we extend our deepest gratitude. We owe a special debt of gratitude to Professor Swati Uparkar, whose priceless counsel, steadfast support, and perceptive criticism have been crucial to the whole study project. This work's direction and quality have been greatly impacted by Professor Uparkar's knowledge and support, which has helped it take on its current form.In addition, we would like to sincerely thank the members of our research group for donating their time and knowledge to this effort. Their cooperation and commitment have enhanced the relevance of our research journey and have surely improved the outcomes reported in this work. We also want to express our sincere gratitude to Shah & Anchor Kutchhi Engineering College for giving us access to the necessary tools and resources, which made it easier to complete this project. Our capacity to complete this important project has been greatly aided by the institution's support and welcoming environment. Finally, this study paper's consummation is a reflection of the group efforts, resources, and support from many people and organisations. We sincerely appreciate their contributions, which have enhanced our study project and helped us get closer to our goals.

## REFERENCES

[1] X. Yin, G. Wu, J. Wei, Y. Shen, H. Qi and B. Yin, "Deep Learning on Traffic Prediction: Methods, Analysis, and Future

Directions," IEEE, 2022.

https://ieeexplore.ieee.org/abstract/document/9352246

[2] Y. Lv, Y. Duan, W. Kang, Z. Li and F.-Y. Wang, "Traffic Flow Prediction With Big Data: A Deep Learning Approach," IEEE,

2015.

https://ieeexplore.ieee.org/document/6894591

[3] R. Lian, W. Wang, N. Mustafa and L. Huang, "Road Extraction Methods in High-Resolution Remote Sensing Images: A



Comprehensive Review," IEEE, 2020. https://www.mdpi.com/2072-4292/11/21/2499 [4] R. G. A. Kumar, "Machine Learning for Real-Time Road Damage Detection," IEEE, 2021. https://ieeexplore.ieee.org/abstract/document/9377751 [5] A. J. J. Smith, "Real-Time Road Damage Detection using Computer Vision," IEEE, 2020. https://ieeexplore.ieee.org/abstract/document/8788687 [6] H. K. K. Lee, "A Deep Learning Approach for Road Damage Detection and Classification," IEEE, 2019. https://onlinelibrary.wiley.com/doi/abs/10.1111/MICE.1 2387 [7] A. G. S. Patel, "Real-Time Road Damage Detection

[7] A. G. S. Patel, "Real-Time Road Damage Detection using Acoustic Sensing and Machine Learning," Journal of Infrastructure

Systems, 2021.

https://ascelibrary.org/doi/10.1061/JPEODX.PVENG-1194

[8] L. D. J. Brown, "Vision-Based Real-Time Pothole Detection and Road Condition Monitoring," Transportation Research and

Technology Development, 2020.

https://sword.cit.ie/cgi/viewcontent.cgi?article=1073&c ontext=ceri