

SECURE AND EFFICIENT IMAGE SCENE CLASSIFICATION USING CNN

T.GEETHA1, R.KAVIYA2, T.KAVIYA2, A.KIRUTHIKA, C.KIRUTHIKA2

 Research Scholar, Dept of CSE, B.S.Abdur Rahman Crescent Institute of Science & Technology, Vandalur, Chennai-600 048 Email : geethat_cse_jan21@crescent.education
 Final year CSE, Dhanalakshmi Srinivasan engineering college ,Perambalur

Abstract: The utilization of remote detecting picture scene order, which endeavors to group remote detecting pictures into various semantic classes relying upon their substance. Profound learning-based remote detecting picture scene classification has created a ton of consideration and accomplished critical steps because of these organizations' solid element mastering abilities. As far as we could possibly know, there hasn't been an extensive examination of late profound learning progresses for scene order in remote detecting pictures. This cycle gives a careful assessment of profound learning calculations for remote detecting picture scene grouping, which is vital given the field's fast advancement. The remote detecting scene is dissected utilizing the profound gaining calculation from the info remote detecting photos, and afterward the profound learning strategy is used. After the pictures have been all prepared, the profound learning strategy predicts the result utilizing exactness, accuracy, review, and F1-score.

Keywords: Scene classification, Convolutional Neural Network (CNN), Remote Sensing (RS).

INTRODUCTION

In opposition to in situ or on location perception, it is the social event of information in regards to a peculiarity or article without coming into direct touch with it. The expression is explicitly utilized concerning gathering information about the Earth and different planets. Topography, land studying, and most of Geology disciplines (like hydrology, environment. meteorology, oceanography, glaciology, and geography) are only a couple of the disciplines that utilization remote detecting. It likewise has involves in the military, knowledge, business, financial, arranging, and compassionate areas, in addition to other things. The expression "remote detecting" is as of now used to portray the recognition and arrangement of Earth-based objects utilizing satellite-or airplane based sensor advances. In light of engendering signals[1], it incorporates the surface, the environment, and the seas (for example electromagnetic radiation). It very well may be partitioned into "dynamic" and

"uninvolved" remote detecting, contingent upon how a sign is communicated to an item by a satellite or airplane and identified by a sensor (when the impression of daylight is recognized by the sensor).

We can gauge and see explicit designs on the World's surface with the assistance of remote detecting pictures, a helpful information hotspot for earth perception. How many remote detecting photos is quickly expanding because of headways in earth perception advancements. This has expanded the need of tracking down the most effective way to use the developing measure of remote detecting information for keen earth perception. Along these lines, it is significant to understand tremendous and complex remote detecting pictures. Scene order of remote detecting pictures has been a significant review subject since it is an essential and troublesome

SJIF Rating: 8.448

ISSN: 2582-3930

issue for accurately deciphering remote detecting data[2[. The objective of remote detecting picture scene grouping is to precisely label furnished remote detecting pictures with foreordained semantic classes. Remote detecting picture grouping at last created three equal order branches at different levels, including pixel-level, object-level, and scene-level characterization, as the spatial goal of remote detecting pictures expanded. It is critical to take note of that we allude to the grouping of remote detecting pictures at the pixel, article, and scene levels by and large as "remote detecting picture arrangement."

The field of PC vision has as of late demonstrated the advantages of profound learning. Picture order and object acknowledgment are significantly further developed utilizing convolutional brain organizations (CNNs, for example, AlexNet [3], VGGNet [4], Origin Net [24], and ResNet [5]. Via preparing CNN-based systems, significant level discriminative highlights can be consequently separated, which are ordinarily utilized before. In the mean time, CNN-based calculations have been utilized in remote detecting and demonstrated to be compelling. The staggered better circle pooling (MICP) strategy was proposed by Kunlun et al. [6] to work on the discriminative force of CNN А **CNN-based** actuations. arrangement calculation in view of multi-facet perceptrons (MLPs) was proposed by Osama et al. [7]. For this situation, the highlights are made utilizing a pre-prepared CNN without completely associated layers. Because of the set number of preparing pictures accessible in each class, this strategy

utilizes information expansion methods to expand

the quantity of preparing pictures accessible.

MLPs were utilized to group the subsequent

include maps. BRBM represents best portrayal

Further developing exactness in remote detecting picture scene order is a difficult undertaking,

principally because of two fundamental reasons. The aeronautical above point of such pictures, right off the bat, can catch various classes of upset highlight types inside one picture, prompting expanded intricacy and expected disarray in grouping targets, for example, arenas and railroad stations. Besides, remote detecting pictures portray objects in the midst of complicated foundations and fluctuating scales, prompting expanded likeness by all accounts and qualities among unmistakable element classes. For example, the two schools and stops have vegetation, making it challenging for the order organization to separate between them precisely [9]. Obviously the precision of remote detecting picture scene characterization is firmly connected with the element extraction strategy from the pictures.

All in all, to improve the model's accentuation on basic element map regions, decrease the effect of immaterial data, upgrade the model's ability for segregation, and subsequently upgrade characterization precision, this paper presents a technique including multi-faceted consideration and component upgrade. This strategy comprises of three sections. The initial segment is to extricate the channel highlights through a preprepared convolutional brain network model. The subsequent part is to remove the area elements of the picture and join them with the channel highlights utilizing the multi-layered consideration module. The third part is to the elements in the improve engaged consideration locales utilizing a component upgrade module. This intends to work on the general representativeness and flexibility of the model while decreasing the impact of meddling highlights and further developing the order exactness.

branch model, made by Zhang et al. [8].

SJIF Rating: 8.448

ISSN: 2582-3930

RELATED WORKS

By 2020, Xinting Yang, Melody Zhang, Jintao Liu1, Qinfeng Gao, Shuanglin Dong, and Chao Zhou would have liked to foster profound learning for insightful fish hydroponics. The uses of profound learning (DL) for shrewd fish hydroponics were completely and top to bottom explored in this cycle. The grouping of species, conduct studies, taking care of decisions, assessments of size or biomass, and expectations of water quality are the divisions. Information and calculations, the two essential parts of manmade reasoning (simulated intelligence), were utilized to break down the depicted techniques' specialized subtleties completely. The capacity of DL to naturally extricate highlights is by a wide margin its most huge expansion, as per execution examinations with customary strategies in view of physically removed highlights. A DL model can productively separate key fish qualities while perceiving fish. Such models outflank more traditional counterfeit element extraction strategies and have major areas of strength for shown in troublesome conditions like low light and high commotion. Moreover, there are burdens to utilizing this, for example, the requirement for broad information assortment and DL preparing because of the wide assortment of fish species and the body shapes and stances that fluctuate significantly contingent upon the progressive phase.

In 2017, Xinhuai Zou, Ming Cheng, Cheng Wang, Yan Xia, and Jonathan Li set off to carry out profound figuring out how to characterize point mists from complex woodlands. In this review, we introduced a shiny new rasterizationbased strategy for characterizing different tree species from TLS point billows of many-sided forest scenes. Our methodology involves individual tree extraction, sound decrease, voxelbased rasterization of tree highlights, and DBN model grouping of tree species. Tests uncover that the two informational indexes achieve high exactness. An intense method for communicating information around three dimensional items is through rasterization. We'll continue to contemplate better techniques to address three dimensional articles from here on out. The organization's instatement of its boundaries doesn't occur indiscriminately; rather, it changes them ahead of time such that makes assembly relatively straightforward. The essential disadvantage of this try is view. Given the visual idea of 3D laser checking, it is difficult to gauge any surface that isn't in that frame of mind of sight of the scanner.

Junwei Han, Dingwen Zhang, Gong Cheng, Lei Guo, and Jinchang Ren meant to fabricate object Location in Optical Remote Detecting Pictures In view of Feebly Managed Learning and Significant Level Component Learning in the year 2015. In this work, we have proposed an original system to handle the issue of item discovery in optical RSIs. The curiosities that recognize the proposed work from past works lie in two significant perspectives. In the first place, rather than utilizing conventional directed or semi regulated learning technique, this paper fostered a WSL system that can considerably diminish the human work of explaining preparing information while accomplishing extraordinary execution. Second, we fostered a profound organization to learn undeniable level elements in a solo way, which offers an all the more impressive descriptor to catch the primary data of items in RSIs. It subsequently can further develop the article recognition execution further. Probes three unique RSI informational collections have shown the adequacy of the proposed work. In this work, we have proposed a clever system to handle the issue of item identification in optical RSIs. The curiosities that recognize the proposed work from past works lie in two significant perspectives. In the first place, rather than utilizing customary directed or semi managed learning procedure, this paper fostered a WSL system that can significantly lessen the human work of

SJIF Rating: 8.448

ISSN: 2582-3930

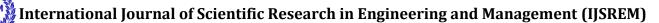
commenting on preparing information while accomplishing extraordinary execution. Second, we fostered a profound organization to learn undeniable level elements in an unaided way, which offers an all the more remarkable descriptor to catch the primary data of items in RSIs. It subsequently can further develop the article recognition execution further. Investigates three unique RSI informational collections have shown the adequacy of the proposed work. The Bayesian structure is utilized for creating precise introductory preparation models and the iterative preparation conspire is utilized to refine the item identifier slowly. However, it likewise delivers back disseminations that are intensely impacted by the priors.

In 2016 saw the formation of Help: A Benchmark Dataset for Execution Assessment of Elevated Scene Order by Gui-Tune Xia, Jingwen Hu, Fan Hu, Baoguang Shi, Xiang Bai, Yanfei Zhong, and Liangpei Zhang. In this review, we initially give an exhaustive examination of flying scene characterization by giving a succinct summary of the accessible techniques. We find that the discoveries on the most broadly utilized datasets are as of now immersed and enormously hinder the headway of ethereal scene order. The biggest and most troublesome dataset for the scene grouping of ethereal pictures, Help, is made as a component of our work to handle the issue. The dataset fills in as a benchmark asset for the exploration local area to improve state of the art ethereal scene examination methods. The essential advantage of giving guide is that it works with the recuperation of homes and jobs following a calamity. Be that as it may, much of the time, particularly in models with a great deal of boundaries, it has a high computational expense.

In 2016, the accompanying people set off to make RSI-CB: An Enormous Scope Remote Detecting Picture Grouping Benchmark through Publicly support Information: Haifeng Li, Xin Dou, Chao Tao, Zhixiang Hou, Jie Chen, Jian Peng, Min Deng, and Ling Zhao. Because of its many astonishing attributes, including constant characterization, fast spread speed, vigorous data, minimal expense, and a lot of information, publicly supported information has turned into the focal point of examination in geographic data science universally. The RSI-CB, which depends on information assembled from people in general, presents novel perspectives and areas of exploration for the advancement of remote detecting datasets. The quantity of classifications and pictures in the RSI-CB have enormously expanded when contrasted with past remote detecting datasets. The RSI-CB has six classifications that depend on the land-use order standard in China, and every classification has numerous subcategories. Floods and timberland fires that have spread across a huge region are less complex to find, making the preparation of a salvage mission basic and fast. The data created by remote detecting information may not be exact and may just be there briefly, which is the primary detriment of this methodology.

To finish the RS scene classification task in the ongoing framework, propose a double branch organization (ACNet). The grouping model is one of four parts, alongside the equal consideration model, the consideration steady model, and the halfway component extraction model.

The middle of the road include extraction model gains information on the worldwide elements of the info picture matches, which were made through spatial pivot. The neighborhood data from RS pictures is then completely investigated utilizing two attentional procedures that are being utilized simultaneously. There are various downsides associated with this work on, including It is costly to dissect monotonous pictures in the event that it is important to assess different pieces of the picture highlights, articles can be misclassified or confounded, mutilations might show up in a picture attributable to the



SJIF Rating: 8.448

ISSN: 2582-3930

general movement of sensor and source

PROPOSED METHODOLOGY

As of late, Convolutional Brain Organizations (CNNs) have acquired extraordinary prevalence in the field of scene classification[9]. Old style networks like GoogleNet [3], MobileNet [11], and EfficientNet [10] have been created to further grouping exactness by learning develop significant level data. He et al. [12] proposed a leftover block to upgrade the model's memory limit, successfully lessening the likelihood of inclination blast and slope dis-appearance during power lifting. Notwithstanding, CNN's capacity to sum up and catch key discriminative areas is powerless. In this manner, CNNs are frequently joined with consideration systems. Hou et al. [12] proposed a Direction Consideration (CA) module that successfully removes area data by incorporating highlight vectors of two directional directions to forestall overfitting. Cao et al. [13] proposed a VGG VD16 with SAFF, consolidating a pre-prepared VGG network with Self-Mindful Component Combination (SAFF) with collected weighting capacity to extricate scene highlights. Tang et al. [14] proposed a Consideration Reliable module (ACNet) for include extraction. Wang et al.[15] proposed a compelling channel consideration that accentuates the significant data of highlights according to the viewpoint of channels, subsequently further developing arrangement exactness. Be that as it may, the above approaches deal with two issues. First and foremost, most consideration components remove highlights in a solitary element of room or area, making the model powerless in zeroing in on discriminative fundamental data. Besides, because of the rising profundity of the organization, the model is inclined to failing to remember the highlights learned at the shallow level and getting impedance data, which ultimately prompts disarray in classification[26].

To handle the recently referenced issues and further develop the model's grouping capacity, we propose a multi-layered consideration system and element en-hancement model utilizing ResNet50 pre-prepared on the ImageNet dataset as the pattern. This model underscores key data from both area and channel aspects, subsequently tending to the limits of lacking central data experienced in most consideration techniques. Further-more, the element upgrade module focuses on the extraction of discriminative data from the upper layer while stifling obstruction data.

To address the downside of the ongoing framework, the proposed model is introduced. By grouping the dataset of computerized pictures from remote detecting scenes utilizing a profound learning calculation, this framework will work on the precision of the brain network results.

The general order results perform better subsequently. The exactness is viewed as more reliable when the malignant growth picture is anticipated. Separated than killing the disadvantages of the ongoing framework, which incorporate those that outcome from its inadequacies, this system has different advantages. With computerized photographs, CNN builds the screening exactness [17], distinguishing remote detecting scenes takes less time, and a bigger region is covered: Remote detecting licenses local studies on a scope of points as well as the ID of exceptionally enormous elements by considering the covering of extremely wide regions.

Pre-Processing

A few models use pictures with values going from 0 to 1. Others from - 1 to +1. Hence, in the proposed model, information pre-handling is proceeded as a piece of the model (i.e., Rescaling layer).



SJIF Rating: 8.448

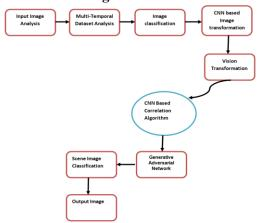
ISSN: 2582-3930

Feature Extraction

In the proposed model, an EfficientNetV2L pretrained is utilized to extricate highlights from the first VHR picture. As per [18], CNN models are described by their width and profundity. Utilizing this methodology, CNN models could be planned with less boundaries and accomplish better arrangement precision. Their unique paper proposed seven such models, called EfficientNetB0 EfficientNetB7. to called EfficientNetV1 CNN models. Increasing CNN models is the premise of the EfficientNetV1 family.

The compound coefficient utilized in this technique is basic and exceptionally compelling. As opposed customary strategies, to EfficientNetV1 consistently scales each aspect in light of a decent arrangement of scaling coefficients. The execution of a model improves when each aspect is scaled. At the point when all organization aspects are adjusted as indicated by the accessible assets, in general execution is moved along. Contrasted with EfficientNetV1, EfficientNetV2 [19] gives quicker preparing velocities and more proficient boundaries. By consolidating preparing mindful brain design search with scaling, the creators upgraded preparing speed simultaneously. Combined MBConv was added to the inquiry space to improve the hunt interaction.

Architecture Diagram



EfficientNetV2 widely used the principal compositional contrasts among MBConv and melded MBConv in its early layers. EfficientNetV2 lean towards more modest extension proportions for MBConv since more modest extension proportions result in less memory access overheads. The more modest portion size in EfficientNetV2 brings about a more modest open field, so more layers are added to redress. EfficientNetV2 misses the mark on last step 1 phase from EfficientNetV1 because of its enormous boundary size and memory access above. In view of [20], EfficientNetV2L utilizes compound scaling like [18], for certain extra enhancements, as displayed in [39]: (1) the derivation picture size is 480, as enormous pictures frequently bring about high memory and preparing speed above; (2) to increment network limit without expanding runtime above, extra layers were added to stages 5 and 6 of the EfficientNetV1 engineering [18].

Multi-facet perceptrons (MLPs), ordinarily known as

feed-forward ANNs, are the most broadly utilized ANN

designs. There are something like three layers: an information layer,

a secret layer, and a result layer. Perceptrons are displayed

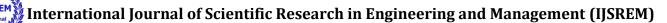
after cerebrum neuron cells and are a fundamental part of

MLP plan. Perceptrons get inputs from past layers and move results to next layers subsequent to performing

certain numerical activities.

Multilayer Perception Algorithm

There are four layers in the proposed MLP plan. To begin with, all picture highlights were standardized through a standardization layer. A standardization interaction guarantees that the



SJIF Rating: 8.448

ISSN: 2582-3930

information dispersion for every pixel is uniform. During network preparing, it combines quickly. Second, 50 units of thickness were utilized. Third, we utilized a dropout layer, as

depicted in [20]. To decrease overfitting, brain organizations utilize dropout regularization to keep away from muddled coadaptations to preparing information. Standard designs can be performed utilizing brain networks utilizing this technique. Fourth, we utilized a strategic relapse calculation (SoftMax) to standardize input values into a vector of significant worth vectors

addressing classes in the VHR dataset that follow a likelihood dissemination. By consolidating earlier perceptions, the learning rate was adjusted utilizing the

Adagrad calculation [21]. Adagrad analyzers are appropriate for inadequate information since they adjust a bigger learning rate update for rare boundaries and a more modest update for regular boundaries. Moreover, the Adagrad streamlining agent carves out opportunity to foresee than other enhancers (e.g., Adadelta, RMSprop, Adam, Nadam, and SGD).

RESULT & DISCUSSION

The outcomes, as introduced in Table iv, demonstrate that our proposed model further develops precision somewhat, accomplishing 95.68% and 93.51% precision for the preparation sets of half and 20%, individually. Moreover, our proposed strategy, Mama FE, beat VGG_VD16 with SAFF, which utilizes pretraining and a consideration instrument by 1.85% and 2.26%, individually, in this manner exhibiting the predominance of our proposed approach.

CONCLUSION

This paper proposes a scene grouping strategy in light of move profound CNNs to work on the presentation of exceptionally high-goal (VHR) symbolism scene order. In the arrangement cycle, a versatile slope calculation (i.e., Adagrad) was utilized related to a multi-facet

perceptron (MLP) to further develop the order precision. We tried the proposed model against two chose VHR scene datasets, and it accomplished high grouping exactness of 97.38% for UC Merced, and 98.76% for PatternNet. By contrasting the proposed model with customary CNN-based models, the exactness is moved along. To make VHR scene characterization more useful for pragmatic applications, further examination is expected to address the inadequacies of the proposed model. To decrease the computational expense of our prepared model, we intend to join highlights into short vector lengths more than the extricated from EfficientNetV2L.

REFERENCES

[1] Zhu et al., "Deep learning for smart agriculture: Concepts, tools, applications, and opportunities," Int. J. Agricultural Biol. Eng., vol. 11, no. 4, pp. 32–44, 2018.

[2] J. Marçais and J.-R. de Dreuzy, "Prospective interest of deep learning for hydrological inference," Ground Water, vol. 55, pp. 688–692, 2017.

[3] X. Zou, M. Cheng, C. Wang, Y. Xia, and J. Li, "Tree classification in complex forest point clouds based on deep learning," IEEE Geosci. Remote Sens. Lett., vol. 14, no. 12, pp. 2360–2364, Dec. 2017.

[4] L. Chen, W. Yang, K. Xu, and T. Xu, "Evaluation of local features for scene classification using VHR satellite images," in Proc. IEEE Joint Urban Remote Sens. Event, 2011, pp. 385–388.

[5] G. Sheng, W. Yang, T. Xu, and H. Sun, "High-resolution satellite scene classification using a sparse coding based multiple feature combination," Int. J. Remote Sens., vol. 33, no. 8, pp. 2395–2412, 2012.

[6] L. Jiao, X. Tang, B. Hou, and S. Wang, "SAR images retrieval based on semantic classification



SJIF Rating: 8.448

and region-based similarity measure for earth observation," IEEE J. Sel. Topics Appl. Earth Observ. Remote Sens., vol.8, no. 8, pp. 3876– 3891, Aug. 2015.

[7] X. Tang and L. Jiao, "Fusion similarity-based reranking for SAR image retrieval," IEEE Geosci. Remote Sens. Lett., vol. 14, no. 2, pp. 242–246, Feb. 2017.

[8] X. Tang, L. Jiao, W. J. Emery, F. Liu, and D. Zhang, "Two-stage reranking for remote sensing image retrieval," IEEE Trans. Geosci. Remote Sens., vol. 55, no. 10, pp. 5798–5817, Oct. 2017.
[9] X. Tang, L. Jiao, and W. J. Emery, "SAR image content retrieval based on fuzzy similarity and relevance feedback," IEEE J. Sel. Topics Appl. Earth Observ. Remote Sens., vol. 10, no. 5, pp. 1824–1842, May 2017.

[10] Q. Zhu, Y. Zhong, L. Zhang, and D. Li, "Scene classification based on the fully sparse semantic topic model," IEEE Trans. Geosci. Remote Sens., vol. 55, no. 10, pp. 5525–5538, Oct. 2017.

[11] R. Xu, Y. Tao, Z. Lu, and Y. Zhong, "Attention-mechanism-containing neural networks for high-resolution remote sensing image classification," Remote Sens., vol. 10, no. 10, p. 1602, 2018.

[12] Q. Zhu, Y. Zhong, L. Zhang, and D. Li, "Adaptive deep sparse semantic modeling framework for high spatial resolution image scene classification," IEEE Trans. Geosci. Remote Sens., vol. 56, no. 10, pp. 6180–6195, Oct. 2018.

[13] Q. Zhu, Y. Zhong, S. Wu, L. Zhang, and D. Li, "Scene classification based on the sparse homogeneous-heterogeneous topic feature model," IEEE Trans. Geosci. Remote Sens., vol. 56, no. 5, pp. 2689–2703, May 2018.

[14] X. Tang, X. Zhang, F. Liu, and L. Jiao, "Unsupervised deep feature learning for remote sensing image retrieval," Remote Sens., vol. 10, no. 8, p. 1243, 2018.

[15] H. Sun, S. Li, X. Zheng, and X. Lu, "Remote sensing scene classification by gated bidirectional

network," IEEE Trans. Geosci. Remote Sens., vol. 58, no. 1, pp. 82–96, Jan. 2020.

[16] X. Tang, C. Liu, J. Ma, X. Zhang, F. Liu, and L. Jiao, "Large-scale remote sensing image retrieval based on semi-supervised adversarial hashing," Remote Sens., vol. 11, no. 17, p. 2055, 2019.

[17] C. Liu, J. Ma, X. Tang, F. Liu, X. Zhang, and L. Jiao, "Deep hash learning for remote sensing image retrieval," IEEE Trans. Geosci. Remote Sens., to be published, doi: 10.1109/TGRS.2020.3007533.

[18] S. R. Gunn et al., "Support vector machines for classification and regression," ISIS Tech. Rep., vol. 14, no. 1, pp. 5–16, 1998.

[19] C. Liu and H. Wechsler, "Gabor feature based classification using the enhanced Fisher linear discriminant model for face recognition," IEEE Trans. Image Process., vol. 11, no. 4, pp. 467–476, Apr. 2002.

[20] X. Lu, X. Zheng, and Y. Yuan, "Remote sensing scene classification by unsupervised representation learning," IEEE Trans. Geosci. Remote Sens., vol. 55, no. 9, pp. 5148–5157, Sep. 2017.