

Weather Forecast and it's Visualization using Augmented Reality: Mobile App

Mrs. SARANYA.S^{#1}, KARTHIKHA.SU^{#2}, SUMITHRA LAVANYA.M^{#3}

¹Assistant professor, Velammal Engineering College, Surapet, Chennai.

²Student, Velammal Engineering College, Surapet, Chennai.

³Student, Velammal Engineering College, Surapet, Chennai.

¹saranyas@velammal.edu.in

²su.karthikha@gmail.com

³sumithralavanya.m@gmail.com

Abstract -- Weather forecasting is the process by which meteorologists project the weather for the future. These forecasts are dependent on a wide range of meteorological factors, including temperature, wind, humidity, rainfall, and a sizable dataset. Devices like the DHT11 sensor, which measures temperature and humidity and provides readings for a particular location, are used to collect data. The real-time integration of digital information into a user's surroundings is known as augmented reality, or AR. Augmented reality adds more details and improves the visual experience of the surrounding environment. Its primary benefit is the way it blends digital and three-dimensional (3D) elements with the user's reality sense. Our project intends to combine augmented reality and a weather forecasting API in a smartphone application. Users will see 3D visuals thanks to this integration, providing a more interesting and practical approach to learn about the local weather conditions in their city.

Keywords – Climate Prediction, Temperature, Humidity, Wind Speed, Rainfall, Weather Conditions, Weather Data, Real-time Forecast, Climate Monitoring, Atmospheric Conditions, Weather Updates, Weather Patterns, Weather App, Mobile Weather, Forecasting API, Augmented Reality, 3D Graphics, Local Weather, Regional Climate, Meteorological Data, DHT11 Sensor, Climatic Parameters.

I. INTRODUCTION

Weather, an ever-changing dance of Earth's atmospheric conditions, poses a constant challenge due to its complexity and unpredictability. Forecasting, the art of predicting these conditions, relies on historical data to decipher the intricate patterns of this dynamic phenomenon. Meanwhile, augmented reality (AR) emerges as a powerful technology, seamlessly integrating real-time information with the physical world. AR enriches user experiences by overlaying virtual enhancements onto the real world, enhancing interaction with surroundings. The combination of weather forecasting and AR offers exciting possibilities. Users can access real-time weather data and visualize it in an immersive manner. Meteorological information can be seamlessly integrated into the physical landscape, providing a captivating understanding of atmospheric conditions. This fusion has the potential to revolutionize how people perceive and engage with weather dynamics, transforming complex data into a visually accessible and user-friendly experience.

II. OVERVIEW OF THE APPLICATION

The integration of weather forecasting and augmented reality (AR) within a mobile application represents a cutting-edge solution aimed at transforming how users engage with meteorological data. Weather forecasting, with its continuous, dynamic, and multidimensional nature, requires innovative approaches to improve accuracy and accessibility. Likewise, visually representing weather data presents challenges in engaging users and conveying complex atmospheric phenomena in an intuitive manner. This mobile application aims to bridge these gaps by combining advanced forecasting models' precision


with AR technology's immersive capabilities, providing users with a visually enriched and user-friendly experience. Its primary objective is to integrate state-of-the-art forecasting models, employing advanced algorithms and data analytics to deliver real-time and accurate weather predictions. This caters to diverse user needs, from outdoor enthusiasts to professionals requiring precise meteorological information. Through augmented reality visualization, the app transforms traditional weather representation into an interactive and immersive experience. Users can overlay weather data onto their surroundings, facilitating a tangible understanding of current and future atmospheric conditions. This approach aims to make meteorological information more accessible and engaging across varying levels of expertise. Emphasizing accessibility, the mobile app prioritizes a user-friendly interface, ensuring ease of navigation and interpretation for individuals with diverse backgrounds. Intuitive controls, interactive features, and personalized settings contribute to an inclusive user experience. Additionally, the app provides real-time updates on evolving weather patterns, including sudden changes in temperature, precipitation, or severe weather alerts. Beyond its practical utility, the app incorporates educational elements to enhance users' understanding of meteorological concepts through interactive tutorials and informative overlays.

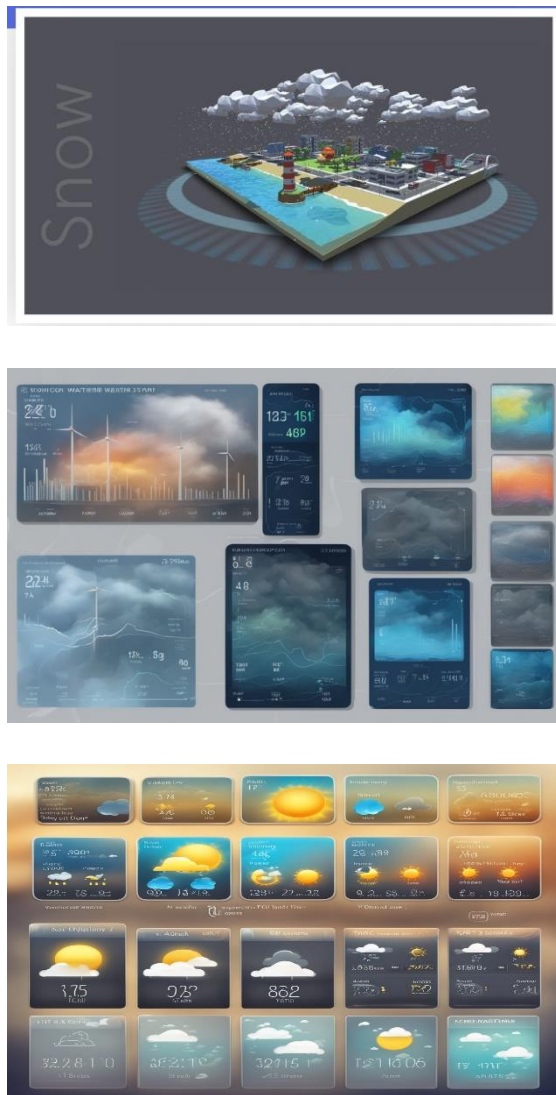
III. CHALLENGES

Weather forecasting faces numerous challenges due to the continuous, multidimensional, and dynamic nature of atmospheric conditions. Accurate predictions require assimilating and analyzing vast amounts of data, presenting a formidable task. Additionally, the chaotic nature of weather processes adds complexity to prediction models, necessitating innovative solutions to enhance accuracy and accessibility. Traditional methods of visualizing weather forecasts, such as charts and graphs, may not fully engage users or provide an intuitive understanding of atmospheric phenomena. To bridge this gap, leveraging technological advancements like augmented reality (AR) holds promise. AR can seamlessly integrate real-time weather data with the physical environment, offering a novel approach to visualization. However, developing and implementing AR-based visualization systems pose challenges, including ensuring real-time accuracy, user-friendly interfaces, and widespread accessibility. Addressing these challenges, a proposal for a mobile app focused on weather forecasting and visualization through AR emerges. This app aims to combine the accuracy of advanced forecasting models with the immersive and interactive capabilities of AR technology. By providing users with a tangible and visually enriched representation of current and future weather conditions, the app seeks to revolutionize how individuals perceive and engage with meteorological information. It promises a more accessible, engaging, and informative experience for users of all backgrounds.

IV. METHODOLOGY

The methodology for developing a mobile app that seamlessly integrates weather forecasting and augmented reality (AR) adopts a comprehensive approach. It begins with integrating cutting-edge weather forecasting models, employing advanced algorithms and data analytics to provide real-time and accurate predictions. The app caters to diverse user needs, serving outdoor enthusiasts as well as professionals requiring precise meteorological information. Simultaneously, the AR component is developed to revolutionize traditional weather visualization, offering an interactive and immersive experience. This involves overlaying weather data onto the user's surroundings, enabling them to grasp current and future atmospheric conditions tangibly. The visualization aims to enhance accessibility and engagement across users with different levels of expertise. A crucial aspect of the methodology is designing a user-friendly interface. Intuitive controls, interactive features, and personalized settings are implemented to ensure easy navigation and interpretation of weather data for users with various backgrounds, contributing to an inclusive user experience. Real-time updates are integrated into the app to keep users informed about evolving weather patterns, including sudden temperature changes, precipitation, and severe weather alerts. This ensures users have access to up-to-date and relevant meteorological information. Furthermore, educational elements are incorporated to deepen users' understanding of meteorological concepts. Interactive tutorials and informative overlays are developed to empower users with knowledge about weather processes, fostering awareness and engagement.





V. PERFORMANCE

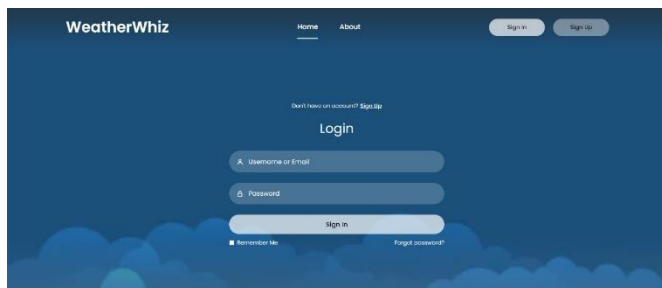


Figure 6.1 : App Overview.

VI. CONCLUSION

In summary, the proposed mobile app represents a groundbreaking fusion of weather forecasting and augmented reality, offering a paradigm shift in how users interact with and interpret meteorological data. Through the seamless integration of advanced forecasting models and the immersive capabilities of AR technology, the app aims to revolutionize weather forecasting. By combining real-time, accurate predictions with interactive visualizations, it provides users with a user-friendly and enriched experience, addressing the challenges of accessibility and comprehension present in traditional weather representations. Moreover, the app not only keeps users informed about evolving weather patterns but also facilitates educational outreach through interactive tutorials, contributing to a deeper understanding of meteorological concepts.

REFERENCES

- Philippe Meister, Jack Miller, Kexin Wang, Michael C. Dorneich, Eliot Winer, "Using Three-Dimensional Augmented Reality to Enhance General Aviation Weather Training".
- Aruna R., Vasuki S., Dhanya M. R., Divya V., Gopika G. S., Harini M., Haritha P., "Weather Forecasting and Its Visualizations Using AI".
- Marko Heinrich, Bruce H. Thomas, Stefan Mueller, Christian Sandor, "An Augmented Reality Weather System".
- Stephan Rasp, Peter D. Dueben, Sebastian Scher, Jonathan A. Weyn, Soukayna Mouatadid, Nils Thuerey, "WeatherBench: A benchmark dataset for data-driven weather forecasting
- E. Kruijff, E. Mendez, E. Veas, and T. Gruenewald. On-Site monitoring of environmental processes using mobileaugmented reality (HYDROSYS). In envip 2010, 2010.
- M. Lehning, I. Völkoch, D. Gustafsson, T. A. Nguyen, M. Stähli, and M. Zappa. ALPINE3D: a detailed model of mountain surface processes and its application to snowhydrology. Hydrol Process, 2128(May 2005):2111–2128,2006.
- C.-R. Lin and R. B. Loftin. Application of virtual reality in the interpretation of geoscience data. In Proceedings of the ACM symposium on virtual reality software and technology 1998 VRST 98, pp 187–194. ACM Press, 1998.
- G. E. Liston and M. Sturm. A snow-transport model for complex terrain. J Glaciol, 44(148):498–516, 1998.
- L. Mitás and H. Mitásova. Distributed soil erosion simulation for effective erosion prevention. Water Resour Res, 34(3):505–516, 1998.

10.C. Mitterer, H. Hirashima, and J. Schweizer. Wet snow instabilities: comparison of measured and modelled liquid water content and snow stratigraphy. *Ann Glaciol*, 52(58):201–208, 2011.

11.King, G.R.; Piekarski, W.; Thomas. ARVino—outdoor augmented reality visualisation of viticulture GIS data. In: B. Werner, editor, *Proceedings of the 4th IEEE/ACM International symposium on mixed and augmented reality*, pp 52–55. IEEE Computer Society, 2005.